Appendix A: Old Fort Bayou Watershed Committee

Valerie Alley	Mississippi Department of Environmental Quality
Amber Banks	St. Martin High School
Andrew Barrett	Mississippi Department of Marine Resources
Laura Bowie	Gulf of Mexico Alliance
Donna Brown	Retired
Jennifer Burgess	City of Ocean Springs
Patrick Chubb	Mississippi Power
Lindsey Coleman	Jackson County Soil & Water Conservation District
Darcie Crew	Jackson County
Carla Culpepper	Ocean Springs Environmental Alliance
Jeremy Edwardson	Gulf Coast National Wildlife Refuge Complex
Mike Freiman	Mississippi Department of Environmental Quality
Chase Glisson	Jackson County Utility Authority
Nick Goyette	Land Trust for the Mississippi Coastal Plain
Sara Guice	Land Trust for the Mississippi Coastal Plain
Matthew Hosey	Jackson County
Ann Hulett	Land Trust for the Mississippi Coastal Plain
Joy Johnson	Old Fort Bayou Civic Association
Neeka King	Jackson County
Lance Middleton	Mississippi Soil & Water Conservation Commission
Stephen Miles	The Preserve Golf Club
Wade Morgan	City of Ocean Springs
Tom Mohrman	The Nature Conservancy
Ajay Parshotam	Mississippi Department of Environmental Quality
Coen Perrott	Mississippi Department of Environmental Quality
Rhonda Price	Mississippi Department of Marine Resources
Ali Rellinger	Mississippi State University Coastal Research & Extension Center/Program for Local Adaptation to Climate Effects
Shea Scarborough	St. Martin High School
Natalie Segrest	Mississippi Department of Environmental Quality
Tracie Sempier	Mississippi-Alabama Sea Grant Consortium and Gulf of Mexico Alliance
Liz Smith-Incer	National Park Service
Judy Steckler	Land Trust for the Mississippi Coastal Plain, Retired

Darryl Williams	U.S. Environmental Protection Agency Region IV
Jennifer Wittmann	Mississippi Department of Marine Resources
Nina Woodard	Mississippi State University Coastal Research & Extension Center/Program for Local Adaptation to Climate Effects

Appendix B: MDEQ Water Quality Testing MISSISSIPPI DEPARTMENT OF ENVIRONMENTAL QUALITY

Office of Pollution Control Laboratory 1542 Old Whitfield Road Pearl MS 39208 601-961-5701

Sample Results

To: CHARLES THO	MPSON		Study:	SPECIAL STUDY MONITORING
CHIP BRAY			County:	059 JACKSON
Sample ID:	AA84453		Basin: QA Type:	GRAB SAMPLE
Location Name:	ST MARTIN CLASS		Division Code:	5700
Location Description		VE	Requested By:	CHARLES THOMPSON
	OAKS		Date Collected:	03/18/2019
Location Code:	SPECIALSTUDYMONITOR		Time Collected:	930
Other No.:			Sample Collector:	BBOSCH
Permit No.:			Delivery Mode:	DOUGLAS
Discharge No.:			Received at Lab by:	TAMMY SAWYER
Master Al No.:	0		Date Received at Lab:	03/22/2019
Latitude:			Time Received at Lab:	0935
Longitude:				

ANALYTE	METHOD	RESULT	UNITS	MQL	ANALYST
Chemical Oxygen Demand	EPA 410.4	<mql< td=""><td>mg/L</td><td>10</td><td>MROBBINS</td></mql<>	mg/L	10	MROBBINS
Ammonia	LC 10-107-06-1-C	0.19	mg/L	0.04	GMCDUFFIE
Nitrogen, Total Nitrite-Nitrate	LC 10-107-04-1-C	0.03	mg/L	0.02	AMESSEMORE
Phosphorus, Total	LC 10-115-01-1-C	0.14	mg/L	0.02	VSTAMPS
Nitrogen, Total Kjeldahl	LC 10-107-06-2-E	0.62	mg/L	0.1	VSTAMPS
Carbon, Total Organic	SM 5310 B	8	mg/L	1	GMCDUFFIE

ug/L: micrograms/Liter mg/L: milligrams/Liter mg/kg: milligrams/kilogram ug/g: micrograms/gram ppm: parts per million ppb: parts per billion	ABBREVIATIONS / DEFINITIONS <: less than MCL: Maximum Contaminant Level MQL: Method Quantitation Limit LSPC: result less than lower specification USPC: result greater than upper specification TIE: Tentatively Identified or Estimated	>: greater than z: surrogate COC Date: Date Chain of Custody Signed COC TIME: Time Chain of Custody Signed
SAMPLE COMMENTS		
Sample Validation Date 07/	16/2019	
Validated By	Win Scanny 7-16-19	
Date Report Printed 07/16	6/2019	

æ	SU	RFACE WATER	T OF ENVIRONMENTAL QUALITY MONITORING PROGRAM	Chip Bray
	Project:		elve Daks QA Type:	CAUCK INGAP SIN
Waterbody Name:	Martin a	class Ju	elve Dales QA Type:	Run#:
enSPIRE. No.:	20 (Da	te Sampled (MMDDYY): 031819	_Time (Military):
Study: Kiolo				
GENERAL INFORMATI			CHK PARAMETER	
Sampling Location:	Thele	Daks	(X) NAME - <u>X</u> Sample Depth (ft) Fec ColMF (/100mL)	PARAMETER ANALYST
Lat:I	long:		pH (SU) Water Temp (°C)	6.01
County:	= h		 Dissolved Oxygen (mg/L) Dissolved Oxygen (% Sat) 	5.45
Collectors: Bosch S				<u>3444</u> <u>1.8</u>
Sample Type: Grab(X) Other:			Turbidity (NTU) COD (mg/L)	
ENVIRONMENTAL CON			TOC (mg/L) Total Phosphorus (mg/L)	
Approx Wind Speed/Directi	GA	IE	TKN (mg/L) Ammonia (mg/L)	
Mark your choices below:			Nitrite + Nitrate (mg/L)	
	Air Temp (°F)	Recent Rain	TSS (mg/L)	
Clear (<1%)	Hot	None	Total Alkalinity (mg/L) Total Chlorides (mg/L)	
Scattered (1-50%)	Warm	Light	Hardness (mg/L)	
Broken (60-90%)	Cool	Medium	Ambient Metals (mg/L)	
Øvercast (>90%)	Cold	Heavy	Other Parameters:	
Overeast (= 9078)	Cold	Ticavy		
Tidal Conditions:				
HYDROLOGICAL DATA	<u>×</u>		ADDITIONAL COMMENTS	
Tape Reading (ft)			Bridge Affects: no bridge	ge taken from
+ Ding Whap (ft)			The bank	1 De de la
= Tape Down (ft)				rsh, weods, oochs
Remarks (i.e., RP Location)	:		homes pasture	
			Photograph ID:	Picture #:
			Photograph Description: US	1
TRANSPORTATION OF	SAMPLE			
To Lab: Bus	OPC Vel	nicle		Picture #:
Other	-		Photograph Description: DS	
Received in Lab by:	my Sc	ing		
Date/Time: 3,22-1	190	6935	Other:	5.
Comments:		1	-	
Division Charge Code:			Preservatives:	6 e
Lab Bench #:	84	453		

MISSISSIPPI DEPARTMENT OF ENVIRONMENTAL QUALITY

Office of Pollution Control Laboratory 1542 Old Whitfield Road Pearl MS 39208 601-961-5701 Sample Results

To: CHARLES THOM	MPSON	Study:	SPECIAL STUDY MONITORING
CHIP BRAY		County:	059 JACKSON
Sample ID:	AA84454	Basin: QA Type:	GRAB SAMPLE
Location Name:	ST MARTIN CLASS	Division Code:	5700
Location Description:	OLD FORT BAYOU AT THE	Requested By:	CHARLES THOMPSON
	PRESERVE GOLF COUR	Date Collected:	03/18/2019
Location Code:	SPECIALSTUDYMONITOR	Time Collected:	1130
Other No.:		Sample Collector:	BBOSCH
Permit No.:		Delivery Mode:	DOUGLAS
Discharge No.:		Received at Lab by:	TAMMY SAWYER
Master Al No.:	0	Date Received at Lab:	03/22/2019
Latitude:		Time Received at Lab:	0935
Longitude:			

ANALYTE	METHOD	RESULT	UNITS	MQL	ANALYST
Chemical Oxygen Demand	EPA 410.4	30	mg/L	10	MROBBINS
Ammonia	LC 10-107-06-1-C	<mql< td=""><td>mg/L</td><td>0.04</td><td>GMCDUFFIE</td></mql<>	mg/L	0.04	GMCDUFFIE
Nitrogen, Total Nitrite-Nitrate	LC 10-107-04-1-C	0.03	mg/L	0.02	AMESSEMORE
Phosphorus, Total	LC 10-115-01-1-C	0.02	mg/L	0.02	VSTAMPS
Nitrogen, Total Kjeldahl	LC 10-107-06-2-E	0.24	mg/L	0.1	VSTAMPS
Carbon, Total Organic	SM 5310 B	4	mg/L	1	GMCDUFFIE

ug/L: micrograms/Liter mg/L: milligrams/Liter mg/kg: milligrams/kilogram ug/g: micrograms/gram ppm: parts per million ppb: parts per billion	ABBREVIATIONS / DEFINITIONS <: less than MCL: Maximum Contaminant Level MQL: Method Quantitation Limit LSPC: result less than lower specification USPC: result greater than upper specification TIE: Tentatively Identified or Estimated	>: greater than z: surrogate COC Date: Date Chain of Custody Signed COC TIME: Time Chain of Custody Signed
SAMPLE		
COMMENTS		
Sample Validation Date 07/1	16/2019	
Validated By	16/2019 Luin Scamph 7-16-19	
Date Report Printed 07/16	5/2019	

MISSISPE DEPARTMENT OF			NT OF ENVIRONMENTAL QUALITY R MONITORING PROGRAM	Data to: Chip Bray Chuck Thompson
	110jeet.	1	1 D oid Fort Barro	od population
Waterbody Name: 54.	Martin	n c (455	The Preserve QA Type:	Run#:
enSPIRE. No.:	z ,		Date Sampled (MMDDYY): 031 819	_Time (Military): 130
Study: Bioleg			ANALYTICAL DATA	
GENERAL INFORMAT	ION		CHK PARAMETER	
Sampling Location: The	Preserve	Golf Cerry	Fec ColMF (/100mL)	PARAMETER ANALYST
Lat:	Long:		pH (SU) Water Temp (°C)	4.92
County:	Son		Dissolved Oxygen (mg/L)	5.75
Collectors: Bos ch				36
	Sample# (11ssue, 1		Salinity	0.00
Sample Type: Grab(X)			Turbidity (NTU)	
Other:			COD (mg/L) TOC (mg/L)	
ENVIRONMENTAL CO	NDITIONS		Total Phosphorus (mg/L)	
Approx Wind Speed/Direc		19	TKN (mg/L) Ammonia (mg/L)	
Mark your choices below:			Nitrite + Nitrate (mg/L)	
% Clouds	Air Temp (°F)	Recent Rain	TSS (mg/L)	
	Hot	None	Total Alkalinity (mg/L) Total Chlorides (mg/L)	<u> </u>
Clear (<1%)				
Scattered (1-50%)	Warm	Light	Hardness (mg/L) — Ambient Metals (mg/L)	
Broken (60-90%)	Cool	Medium	Other Parameters:	
Overcast (>90%)	Cold	Heavy		
Tidal Can ditionat				
Tidal Conditions:		1		
HYDROLOGICAL DAT	10.01		ADDITIONAL COMMENTS	leading to
Tape Reading (ft)			Bridge Affects: Dr. dge	
+ Ding Whap (ft)	1.0 0		gott course	a Gard
= Tape Down (ft)			Watershed Observations: week	is got course
Remarks (i.e., RP Location	ı):			U
			Photograph ID:	Picture #:
TRANSPORTATION OF			Photograph ID:	Picture #:
To Lab: Bus			Photograph Decorintion: DS	
Other			Photograph Description: DS	
Received in Lab by:	im -	aug -		
Date/Time: <u>3-22-</u>	170	6935	Other:	
Comments:				
Division Charge Code:			Preservatives:	
Lab Bench #:				
		0112		REVISED 0123

MISSISSIPPI DEPARTMENT OF ENVIRONMENTAL QUALITY

Office of Pollution Control Laboratory 1542 Old Whitfield Road Pearl MS 39208 601-961-5701

Sample Results

To: COHEN PARRO	тс	Study:	SPECIAL STUDY MONITORING
BRIAN BOSCH		County:	059 JACKSON
		Basin:	
Sample ID:	AA91422	QA Type:	
Location Name:	ST MARTIN BIOLOGY CLASS	Division Code:	3329
Location Description	n: TWELVE OAKS COASTAL	Requested By:	COEN PERROTT
	PRESERVE OLD FORT BA	Date Collected:	03/16/2021
Location Code:	SPECIALSTUDYMONITOR	Time Collected:	1000
Other No.:	002	Sample Collector:	BBOSCH
Permit No.:		Delivery Mode:	DOUGLAS
Discharge No.:		Received at Lab by:	AMY GRAY
Master Al No.:	0	Date Received at Lab:	03/18/2021
Latitude:		Time Received at Lab:	0913
Longitude:			

ANALYTE	METHOD	RESULT	UNITS	MQL	ANALYST
Depth, Sample, Max (ft)		0.5	ft	0	BBOSCH
Chemical Oxygen Demand	EPA 410.4	<mql< td=""><td>mg/L</td><td>10</td><td>SSMITH</td></mql<>	mg/L	10	SSMITH
Ammonia	LC 10-107-06-1-C	<mql< td=""><td>mg/L</td><td>0.04</td><td>AMESSEMORE</td></mql<>	mg/L	0.04	AMESSEMORE
Nitrogen, Total Nitrite-Nitrate	LC 10-107-04-1-C	<mql< td=""><td>mg/L</td><td>0.02</td><td>GMCDUFFIE</td></mql<>	mg/L	0.02	GMCDUFFIE
Phosphorus, Total	LC 10-115-01-1-C	0.12	mg/L	0.02	AMESSEMORE
Nitrogen, Total Kjeldahl	LC 10-107-06-2-E	0.40	mg/L	0.1	AMESSEMORE
Carbon, Total Organic	SM 5310 B	3.70	mg/L	1	AMESSEMORE

ug/L: micrograms/Liter mg/L: milligrams/Liter mg/kg: milligrams/kilogram ug/g: micrograms/gram ppm: parts per million ppb: parts per billion

SAMPLE COMMENTS

ABBREVIATIONS / DEFINITIONS

<: less than MCL: Maximum Contaminant Level MQL: Method Quantitation Limit LSPC: result less than lower specification USPC: result greater than upper specification TIE: Tentatively Identified or Estimated >: greater than z: surrogate COC Date: Date Chain of Custody Signed COC TIME: Time Chain of Custody Signed

Sample Validation Date 06/02/2021

in Sa L 6-2-21

Date Report Printed

Validated By

06/02/2021



MISSISSIPPI DEPARTMENT OF ENVIRONMENTAL QUALITY

a.

MISSISIPPI DEPARTMENT OF ENVIRONMENTAL QUALITY	SU	JRFACE WATER M	QA Type: Run#: Sampled (MMDDYY): 03/6 ²¹ Time (Military):
Waterbody Name: St Mar	rtin Biology Class		QA Type: Run#:
enSPIRE. No.: 002		Date	e Sampled (MMDDYY): 03/621 Time (Military): 1000
Study: Biology Class AP			Lab Bench #:
GENERAL INFORMA			ANALYTICAL DATA
Sampling Location: Twel	ve Oaks Coastal Pre	eserve Old Fort Bayou	CHKPARAMETER(X)NAMEXSample Depth (ft)
			Fec ColMF (/100mL)
Lat:	_Long:		X Water Temp (°C)
			<u>X</u> Dissolved Oxygen (mg/L) <u>X</u> Dissolved Oxygen (% Sat)
Collectors: 1505 h	_Sample# (Tissue,	Sed):	X Water Temp (°C) X Dissolved Oxygen (mg/L) X Dissolved Oxygen (% Sat) X Conductivity (µmhos/cm) Salinity Constant of the reading
Sample Type: Grab(X)	<i>K</i>)		_X_Turbidity (NTU)
Other:	4		<u>X</u> COD (mg/L) <u>X</u> TOC (mg/L)
ENVIRONMENTAL C	ONDITIONS	/	<u>X</u> _Total Phosphorus (mg/L)
Approx Wind Speed/Dire	ection: <u> </u>	2	X_Ammonia (mg/L)
Mark your choices below	:		<u>X</u> Nitrite + Nitrate (mg/L)
% Clouds	Air Temp (°F)	Recent Rain	_X_Total Alkalinity (mg/L)
Clear (<1%)	Hot	None	X_Total Chlorides (mg/L)
Scattered (1-50%)	Warm	Light	Hardness (mg/L)
Broken (60-90%)	Cool	Medium	Ambient Metals (mg/L)
Overcast (>90%)	Cold	Heavy	Other Parameters:
Tidal Conditions:	Incom	.ny	
HYDROLOGICAL DA		U ,	ADDITIONAL COMMENTS
Tape Reading (ft)	faken b	y mading	Bridge Effects: No bridge. Had to wade
+ Ding Whap (ft)]]	
= Tape Down (ft)			Watershed Observations: Marsh, docks, homes
Remarks (i.e., RP Locatio	on):		Woods
			Photograph ID: Picture #:
2			Photograph Description: US
TRANSPORTATION C	DF SAMPLE		
To Lab: Bus	OPC Ve	hicle	Photograph ID: Picture #:
Other	2		Photograph Description: DS
Received in Lab by:	impsi	ay	
Date/Time: 318		3 0	Other:
Comments:			
Division Charge Code:	3	91422	

MISSISSIPPI DEPARTMENT OF ENVIRONMENTAL QUALITY

Office of Pollution Control Laboratory 1542 Old Whitfield Road Pearl MS 39208 601-961-5701

Sample Results

л	Study:	SPECIAL STUDY MONITORING
	County:	059 JACKSON
AA91421		
ST MARTIN BIOLOGY CLASS	Division Code:	3329
PRESERVE GOLF COURSE OLD	Requested By:	COEN PERROTT
	Date Collected:	03/16/2021
SPECIALSTUDYMONITOR	Time Collected:	900
001	Sample Collector:	BBOSCH
	Delivery Mode:	DOUGLAS
	Received at Lab by:	AMY GRAY
0	Date Received at Lab:	03/18/2021
	Time Received at Lab:	0913
	AA91421 ST MARTIN BIOLOGY CLASS PRESERVE GOLF COURSE OLD FORT BAYOU SPECIALSTUDYMONITOR 001	AA91421County: Basin: QA Type: Division Code:ST MARTIN BIOLOGY CLASSDivision Code: Requested By: Date Collected: Time Collected: Sample Collector: Delivery Mode: Received at Lab by:0Date Received at Lab by: Date Received at Lab:

ANALYTE	METHOD	RESULT	UNITS	MQL	ANALYST
Depth, Sample, Max (ft)		0.5	ft	0	BBOSCH
Chemical Oxygen Demand	EPA 410.4	28	mg/L	10	SSMITH
Ammonia	LC 10-107-06-1-C	<mql< td=""><td>mg/L</td><td>0.04</td><td>AMESSEMORE</td></mql<>	mg/L	0.04	AMESSEMORE
Nitrogen, Total Nitrite-Nitrate	LC 10-107-04-1-C	0.05	mg/L	0.02	GMCDUFFIE
Phosphorus, Total	LC 10-115-01-1-C	0.02	mg/L	0.02	AMESSEMORE
Nitrogen, Total Kjeldahl	LC 10-107-06-2-E	0.24	mg/L	0.1	AMESSEMORE
Carbon, Total Organic	SM 5310 B	5.71	mg/L	1	AMESSEMORE

ABBREVIATIONS / DEFINITIONS

ug/L: micrograms/Liter mg/L: milligrams/Liter mg/kg: milligrams/kilogram ug/g: micrograms/gram ppm: parts per million ppb: parts per billion <: less than MCL: Maximum Contaminant Level MQL: Method Quantitation Limit LSPC: result less than lower specification USPC: result greater than upper specification TIE: Tentatively Identified or Estimated >: greater than z: surrogate COC Date: Date Chain of Custody Signed COC TIME: Time Chain of Custody Signed

SAMPLE COMMENTS

Sample Validation Date 06/

06/02/2021 in Santa 6-2-21

Date Report Printed

Validated By

06/02/2021



MISSISSIPPI DEPARTMENT OF ENVIRONMENTAL QUALITY SURFACE WATER MONITORING PROGRAM



MISSISHIPI DEPARTMENT OF ENVIRONMENTAL OLIVALITY			Γ OF ENVIRONMENTAL QUAI MONITORING PROGRAM	results to perrol assessmental duality
Waterbody Name: St Mar	tin Biology Class		()A Type:	Run#:
enSPIRE. No.: 001		Da	ate Sampled (MMDDYY): <u>© 316</u>	21 Time (Military): 0900
Study: Biology Class AP_			ANALYTICAL DATA	
GENERAL INFORMAT		14	CHK PARAMETER	
Sampling Location: The P		e Old Fort Bayou	(X) NAME - <u>X</u> Sample Depth (ft) Fec ColMF (/100mL)	PARAMETER ANALYST
Lat:	_Long:		pH (SU) Water Temp (°C)	no parameter readings
County: Jackson			 <u>X</u> Dissolved Oxygen (mg/L) <u>X</u> Dissolved Oxygen (% Sat) 	talean by ne
Collectors: Josh	_Sample# (Tissue, S	Sed):		Class took readings
Sample Type: Grab(X)			X_Turbidity (NTU) X_COD (mg/L)	
Other:			\underline{X} TOC (mg/L)	
ENVIRONMENTAL CO	ONDITIONS	~	<u>X</u> Total Phosphorus (mg/L) <u>X</u> TKN (mg/L)	
Approx Wind Speed/Dire	ction:	>	X Ammonia (mg/L) Nitrite + Nitrate (mg/L)	
Mark your choices below:	:1		\underline{X} TSS (mg/L)	
% Clouds	Air Temp (°F)	Recent Rain	X_Total Alkalinity (mg/L)	
Clear (<1%)	Hot	None	X Total Chlorides (mg/L)	
Scattered (1-50%)	Warm	Light	Hardness (mg/L)	
Broken (60-90%)	Cool	Medium	Ambient Metals (mg/L)	
Overcast (>90%)	Cold	Heavy	Other Parameters:	
Tidal Conditions: <u>HYDROLOGICAL DA'</u> Tape Reading (ft) + Ding Whap (ft)	TA /6.10	0	ADDITIONAL COMMEN Bridge Effects: ^ ohe	<u>TS</u>
= Tape Down (ft)			Watershed Observations: (solf course close by
Remarks (<i>i.e.</i> , RP Locatio			woods logs	Solf course close by
			Photograph ID:	Picture #:
			_	5
TD A NSDODT A TION O	NE SAMPI E			
TRANSPORTATION C To Lab: Bus		ahicle	Photograph ID:	Picture #:
Other				5
Received in Lab by:	man	210-		
Date/Time: 318	0/	12	Other:	
Comments:		/		
commento			_	
Division Charge Code:				
Lab Bench #:		91421		
		1.1.		REVIS1D 05112020

MISSISSIPPI DEPARTMENT OF ENVIRONMENTAL QUALITY

Office of Pollution Control Laboratory 1542 Old Whitfield Road Pearl MS 39208 601-961-5701

Sample Results

To: EMILY COTTON	N	Study:	SPECIAL STUDY MONITORING
Sample ID: Location Name:	AB01491 OLD FORT BAYOU	County: Basin: QA Type: Division Code:	059 JACKSON GRAB SAMPLE 7700
Location Description	: TWELVE OAKS	Requested By:	EMILY COTTON
Location Code: Other No.: Permit No.:	SPECIALSTUDYMONITOR	Date Collected: Time Collected: Sample Collector: Delivery Mode:	04/06/2023 1129 WDUNNAWAY DOUGLAS
Discharge No.:		Received at Lab by:	AMY GRAY
Master Al No.: Latitude: Longitude:	0	Date Received at Lab: Time Received at Lab:	04/07/2023 0953

	METHOD	RESULT	UNITS	MQL	ANALYST
Specific Conductance, Field	EPA 120.1	6701.21	umhos/cm	1	WDUNAWAY
Depth, Sample, Max (ft)		0.5	ft	0	WDUNAWAY
Oxygen, Dissolved, Percent Saturation	EPA 360.1	67.68	%	0	WDUNAWAY
Oxygen, Dissolved, Analysis by Probe	EPA 360.1	5.48	mg/L	0	WDUNAWAY
pH, Field Measurement	EPA 150.1	6.84	pH units		WDUNAWAY
Salinity	SM 2520 B	3.719	ppt	0	WDUNAWAY
Temperature, Water	EPA 170.1	25.4289	degrees C	0	WDUNAWAY
Alkalinity as CaCO3	SM 2320 B	22.3	mg/L	10	MTHOMAS
Chloride	LC 10-117-07-1-B	VOID	mg/L	1.0	GMCDUFFIE
Chemical Oxygen Demand	EPA 410.4	VOID	mg/L	10	MTHOMAS
Ammonia	LC 10-107-06-1-C	<mql< td=""><td>mg/L</td><td>0.04</td><td>AMESSEMORE</td></mql<>	mg/L	0.04	AMESSEMORE
Nitrogen, Total Nitrite-Nitrate	LC 10-107-04-1-C	<mql< td=""><td>mg/L</td><td>0.02</td><td>JFRILOT</td></mql<>	mg/L	0.02	JFRILOT
Phosphorus, Total	LC 10-115-01-1-C	<mql< td=""><td>mg/L</td><td>0.02</td><td>AMESSEMORE</td></mql<>	mg/L	0.02	AMESSEMORE
Nitrogen, Total Kjeldahl	LC 10-107-06-2-E	0.31	mg/L	0.1	AMESSEMORE
Carbon, Total Organic	SM 5310 B	5.36	mg/L	1	AMESSEMORE
Solids, Total Suspended	SM 2540 D	8	mg/L	4	MTHOMAS

ABBREVIATIONS / DEFINITIONS

ug/L: micrograms/Liter mg/L: milligrams/Liter mg/kg: milligrams/kilogram ug/g: micrograms/gram ppm: parts per million ppb: parts per billion <: less than MCL: Maximum Contaminant Level MQL: Method Quantitation Limit LSPC: result less than lower specification USPC: result greater than upper specification TIE: Tentatively Identified or Estimated

his banky

>: greater than z: surrogate COC Date: Date Chain of Custody Signed COC TIME: Time Chain of Custody Signed

SAMPLE
COMMENTSCL: VOID DUE TO SALTWATER INTERFERENCE. GM
COD: VOID DUE TO SALTWATER INTERFERENCE. MT

Sample Validation Date 06/14/2023

Validated By

Date Report Printed

06/14/2023

	OF ENVIRONMENT DUALI MONITORING PROGRAM	sto lotton	ALL CONTRACTION
Waterbody Name: 012 Fort Bayou @ Tuch	UL DAKS QA Type: NU	, IIRun#:	0
enSPIRE. No.: <u>NA</u> Date	Sampled (MMDDYY): 04062	3	1129
Study: Ambient Fixed Monitoring	ANALYTICAL DATA		
GENERAL INFORMATION	CHK PARAMETER		
Sampling Location: Underneath Observation DOINF	(X) NAME <u>X</u> Sample Depth (ft) <u>Fec</u> ColMF (/100mL)	PARAMETER	ANALYST
	X_pH (SU)	25.42094	uno
	X_Water Temp (°C) X_Dissolved Oxygen (mg/L)	6.48	-UND
County: Collectors:Sample# (Tissue, Sed):AAAAAAAAAAAAAAAAAAAAAAAAAAAAAAAA	X_Dissolved Oxygen (% Sat) X_Conductivity (µmhos/cm)	671.21	wo
Collectors:Sample# (1issue, Sed):	Salinity	3.719	w
Sample Type: Grab(X)	<u>X</u> Turbidity (NTU)		
Other: NON	<u>_X_</u> COD (mg/L) _X_TOC (mg/L)		
ENVIRONMENTAL CONDITIONS	X Total Phosphorus (mg/L)		
Approx Wind Speed/Direction:	<u>X</u> TKN (mg/L) <u>X</u> Ammonia (mg/L)		
Mark your choices below:	X_Nitrite + Nitrate (mg/L) X_TSS (mg/L)		
% Clouds Air Temp (°F) Recent Rain			
Clear (<1%) Hot None	<u>X</u> Total Alkalinity (mg/L) X_Total Chlorides (mg/L)		
Scattered (1-50%) Warm Light	Hardness (mg/L)		
Broken (60-90%) Cool Medium	Ambient Metals (mg/L)		
Overcast (>90%) Cold Heavy	Other Parameters:		
Concest (2000) Cond Meavy			
Tidal Conditions:			
HYDROLOGICAL DATA	ADDITIONAL COMMENTS		
Tape Reading (ft)/A WCY Walcd	Bridge Effects:		
+ Ding Whap (ft) into ullic			
= Tape Down (ft)	Watershed Observations:		
Remarks (<i>i.e.</i> , RP Location):			
	Photograph ID:	Picture #:	
	Photograph Description: US	<u></u>	<u> </u>
TRANSPORTATION OF SAMPLE			
To Lab: Bus OPC Vehicle	Photograph ID:	Picture #:	
Other	Photograph Description: DS		
Received in Lab by: my lenen		· · · · · · · · · · · · · · · · · · ·	- · · · · · · · · · · · · · · · · · · ·
Date/Time: 4/1/23 953	Other:		
Comments:			
Division Charge Code:	• <u>•</u> ••••••••••••••••••••••••••••••••••	······································	<u> </u>
Lab Bench #: 1491			

MISSISSIPPI DEPARTMENT OF ENVIRONMENTAL QUALITY

Office of Pollution Control Laboratory 1542 Old Whitfield Road Pearl MS 39208 601-961-5701

Sample Results

To: EMILY COTTON		Study:	SPECIAL STUDY MONITORING
Sample ID: Location Name:	AB01488 OLD FORT BAYOU	County: Basin: QA Type: Division Code:	059 JACKSON GRAB SAMPLE 7700
	BRIDGE AT PRESERVE GOLF	Requested By:	EMILY COTTON
	COURSE	Date Collected:	04/06/2023
Location Code:	SPECIALSTUDYMONITOR	Time Collected:	1055
Other No.:		Sample Collector:	WDUNNAWAY
Permit No.:		Delivery Mode:	DOUGLAS
Discharge No.:		Received at Lab by:	AMY GRAY
Master Al No.: Latitude: Longitude:	0	Date Received at Lab: Time Received at Lab:	04/07/2023 0953

ANALYTE	METHOD	RESULT	UNITS	MQL	ANALYST
Specific Conductance, Field	EPA 120.1	59.1101	umhos/cm	1	WDUNAWAY
Depth, Sample, Max (ft)		0.5	ft	0	WDUNAWAY
Oxygen, Dissolved, Percent Saturation	EPA 360.1	58.68	%	0	WDUNAWAY
Oxygen, Dissolved, Analysis by Probe	EPA 360.1	5.04	mg/L	0	WDUNAWAY
pH, Field Measurement	EPA 150.1	7.90	pH units		WDUNAWAY
Salinity	SM 2520 B	0.02	ppt	0	WDUNAWAY
Temperature, Water	EPA 170.1	23.19	degrees C	0	WDUNAWAY
Turbidity, Field	EPA 180.1	11.0	NTU	0	WDUNAWAY
Alkalinity as CaCO3	SM 2320 B	<mql< td=""><td>mg/L</td><td>10</td><td>MTHOMAS</td></mql<>	mg/L	10	MTHOMAS
Chloride	LC 10-117-07-1-B	13.2	mg/L	1.0	GMCDUFFIE
Chemical Oxygen Demand	EPA 410.4	25	mg/L	10	MTHOMAS
Ammonia	LC 10-107-06-1-C	<mql< td=""><td>mg/L</td><td>0.04</td><td>AMESSEMORE</td></mql<>	mg/L	0.04	AMESSEMORE
Nitrogen, Total Nitrite-Nitrate	LC 10-107-04-1-C	<mql< td=""><td>mg/L</td><td>0.02</td><td>JFRILOT</td></mql<>	mg/L	0.02	JFRILOT
Phosphorus, Total	LC 10-115-01-1-C	<mql< td=""><td>mg/L</td><td>0.02</td><td>AMESSEMORE</td></mql<>	mg/L	0.02	AMESSEMORE
Nitrogen, Total Kjeldahl	LC 10-107-06-2-E	0.49	mg/L	0.1	AMESSEMORE
Carbon, Total Organic	SM 5310 B	11.2	mg/L	1	AMESSEMORE
Solids, Total Suspended	SM 2540 D	<mql< td=""><td>mg/L</td><td>4</td><td>MTHOMAS</td></mql<>	mg/L	4	MTHOMAS

ABBREVIATIONS / DEFINITIONS

ug/L: micrograms/Liter mg/L: milligrams/Liter mg/kg: milligrams/kilogram ug/g: micrograms/gram ppm: parts per million ppb: parts per billion

SAMPLE COMMENTS

<: less than MCL: Maximum Contaminant Level MQL: Method Quantitation Limit LSPC: result less than lower specification USPC: result greater than upper specification TIE: Tentatively Identified or Estimated >: greater than z: surrogate COC Date: Date Chain of Custody Signed COC TIME: Time Chain of Custody Signed

Sample Validation Date 06/14/2023

Validated By

lua Bankant

Date Report Printed 06/14/2023

AB01488

	PI DEPARTMENT C RFACE WATER MO	DF ENVIRONMENT, QUALI ONITORING PROGRAM	to Lotton (STIDEFARTINENT CHE
Waterbody Name: Old Fort Pruse		QA Type:	Run#:	
enSPIRE. No.:		ampled (MMDDYY): 04062		1055
Study: Ambient Fixed Monitoring		ANALYTICAL DATA		
GENERAL INFORMATION		CHK PARAMETER		
Sampling Location: Bridge at Dru	Serve bolf Carre	(X) NAME <u>X</u> Sample Depth (ft) <u>Fec</u> ColMF (/100mL)	PARAMETER 0.5	ANALYST
Lat: NA Long: NA		X pH (SU) X Water Temp (°C)	7.90	(100) (100)
County: Jackson	······································	X_Dissolved Oxygen (mg/L)	5.04	(men-
Collectors: Sample# (Tissue, See	1): Uerter	<u>X</u> Dissolved Oxygen (% Sat) <u>X</u> Conductivity (µmhos/cm) Salinity	58.68 51.10(0.02	WCD
Sample Type: Grab(X)		<u>_X</u> Turbidity (NTU)	0	
Other: <u>VUI</u>		_X_COD (mg/L) _X_TOC (mg/L)		
ENVIRONMENTAL CONDITIONS		X_Total Phosphorus (mg/L)		
Approx Wind Speed/Direction: 1.7 mg	: NW	<u>X</u> TKN (mg/L) <u>X</u> Ammonia (mg/L)		
Mark your choices below:		<u>X</u> Nitrite + Nitrate (mg/L) X_TSS (mg/L)		· <u> </u>
% Clouds Air Temp (°F)	Recent Rain			
Clear (<1%) Hot	None	<u>X</u> Total Alkalinity (mg/L) <u>X</u> Total Chlorides (mg/L)		
Scattered (1-50%) Warm	Light	Hardness (mg/L)		
Broken (60-90%) Cool	Medium	Ambient Metals (mg/L)		
Overcast (>90%) Cold	Heavy	Other Parameters:		
Tidal Conditions: 10 4 -				
HYDROLOGICAL DATA		ADDITIONAL COMMENTS		
Tape Reading (ft)155 \$Y		Bridge Effects: Null		
+ Ding Whap (ft) ft	·			
= Tape Down (ft) 16.5		Watershed Observations: Woo	ds. trash	
Remarks (<i>i.e.</i> , RP Location):		not much water		
<u> </u>		Photograph ID: NUL	Picture #:	
		Photograph Description: US		
TRANSPORTATION OF SAMPLE				
To Lab: Bus OPC Vehic	le	Photograph ID: Noy	Picture #:	
Other X		Photograph Description: DS		
Received in Lab by: Umy Sra	is			<u> </u>
Date/Time: 4/7/23 953	<u> </u>	Other: Null		
Comments:				
Division Charge Code:				······································
Lab Bench #: 1488			F	EVISED 05112020

.

Appendix C: Jackson County Utility Authority (JCUA) Water Quality Testing

Water Quality Samples - EC Results (Col/100 mL)

Plant/City	Sample Locations	Status	Dec-20	Jan-21	Feb-21
	#38 POTW 1C - Outfall Ditch	Active			
ľ	#39 POTW 1C - Up Stream of Outfall Ditch (run off)	Active			
	#40 POTW 1C - Contact Tank	Active			
wjc	#1 Perigal Creek - Jordan Road Bridge	Active	53.60	579.40	86.20
- The second	#2 Perigal Creek - Jim Ramsay Road Bridge	Quarterly	84.50	1,553.10	547.50
F	#3 Perigal Creek - Daisy Vestry Road Bridge (Inactive)	Inactive		,	
		Active	59.40	37.30	260.30
РМР	#5 Pascagoula River - East 30 ft. Downstream of PMP Outfall	Active	110.60	35.50	461.10
	#6 Pascagoula River - West near GTP Outfall	Active	32.80	71.20	365.40
GTP	#7 Pascagoula River - West 30 ft. Downstream of GTP Outfall	Active	16.00	31.80	517.20
	#8 Escatawpa River -Throat of Channel (Inactive)	Inactive			
ESC	#9 Escatawpa River - 30 ft. Downstream of ETP Outfall (Q)	Quarterly	108.10	21.30	1.00
-	#10 Escatawpa River - East of Hwy 63 Overpass (Q)	Quarterly	63.80	27.20	7.40
	#11 Old Fort Bayou - East of Hwy 609	Active	31.50	14.40	20.90
	#12 Old Fort Bayou Moreton Place (Q)	Quarterly	25.90	33.10	40.40
Old Fort Bayou - East	#13 Old Fort Bayou - Seymour Flats (Q)	Quarterly	26.60	24.70	32.30
- The second		Quarterly	27.80	18.70	20.10
		Active	28.80	12.10	10.80
- F	#41 Gorenflo Rd West of Brittany Boat Launch	Active			
	#16 St. Martin Bayou - Just upstream of Brittany Boat Launch	Active	648.80	261.30	238.20
WJCUD		Active		579.40 1,553.10 37.30 35.50 71.20 31.80 21.30 27.20 14.40 33.10 24.70 18.70 12.10	
#41 G #16 St #42 No #48 Co #17 Co #18 In #43 Pi #19 O		Active			
	#17 Cemetery Bayou - Lemoyne Blvd	Active	2,419.60	2,419.60	727.00
	#18 Inlet of St. Martin Bayou	Active	26.20		7.40
	#43 Pine St.	Active			
	#19 OS Harbor - Kensington Road	Active	866.40	2,419.60	18.50
- F		Active		,	
		Active	21.30	579.40 1,553.10 37.30 35.50 71.20 31.80 21.30 21.30 27.20 14.40 33.10 24.70 18.70 12.10 261.30 261.30 2,419.60 10.80 2,419.60 10.80 365.40 165.80 151.50 88.60 1,986.30 579.40 579.40 31.300 547.50 67.60 13.20	21.10
Ocean Springs		Active	4.10	387.30	648.80
-		Active			
-		Active	8.50	365.40	199.50
WJC #38 POTW 1C - Outfall Ditch Active #39 POTW 1C - Up Stream of Outfall Ditch (run off) Active #40 POTW 1C - Ontatt Tank Active #41 Perigal Creek - Jordan Road Bridge Active #3 Perigal Creek - Jordan Road Bridge Counterly #3 Perigal Creek - Jordan Road Bridge Counterly #3 Perigal Creek - Jordan Road Bridge Counterly #4 Pascagoula River - East 30 ft. Downstream of PMP Outfall Active GTP #6 Pascagoula River - Satt 30 ft. Downstream of GTP Outfall Active #8 Escatawpa River - Throat of Channel (Inactive) Inactive Inactive #8 Escatawpa River - Satt Of Hwy 630 Active Active #9 Escatawpa River - Satt of Hwy 630 Verpass (Q) Quarterly #11 Old Fort Bayou - East of Hwy 609 Active #12 Old Fort Bayou - Near Harris Marine (Q) Quarterly #11 Old Fort Bayou - Near Harris Marine (Q) Quarterly #11 Old Fort Bayou - Near Harris Marine (Q) Quarterly #11 Old Fort Bayou - Near Harris Marine (Q) Quarterly #11 Old Fort Bayou - Near Harris Marine (Q) Quarterly #11 Old Fort Bayou - Near Harris Marine (Q) Quarterly #11 Old Fort Bayou -	5.20		189.20		
Ocean Beach Estates			11.00		133.40
oocun Beach Estates	,		139.60		95.90
Gautier			31.80		2,419.60
				.,	_,
-			461.10	579.40	2,419.60
Pascagoula					_,
· uoougoulu			2,419.60	241,50	2,419.60
-	,		61.20		121.20
			2.00		22.10
Vancleave			36.80	27.20 14.40 33.10 24.70 18.70 12.10 261.30 261.30 2,419.60 10.80 2,419.60 387.30 365.40 165.80 151.50 88.60 1,986.30 1,986.30 579.40 579.40 34.10 13.20 13.40 313.00 547.50 67.60	122.30
		,	579.40		2,419.60
Moss Point	5		61.60		2,419.60
Did Fort Bayou - East WJCUD Ocean Springs Ocean Springs Decean Beach Estates Gautier Pascagoula Vancleave Moss Point	~ /	,	2,419.60		2,419.60
			17.50		114.50
Cumbest Bluff	-			10.20	114.00
	Ĵ,				1,413.60

*Coastal Recreational Waters - Water contact is discouraged on MS public access bathing beaches along the shoreline of Jackson County when EC exceed 104 colonies per 100 mL. Results above that limitation are highlighted in yellow.

Plant/City		Mar-21	Apr-21	May-21	Jun-21	Jul-21	Aug-21	Sep-21	Oct-21
	#38								
	#39								
	#40								
MJC	#1	25.30	547.50	648.80	365.40	2,419.60	2,419.60	517.20	122.30
ľ	#2	25.90	488.40	410.60	290.90	2,419.60	2,419.60	727.00	152.90
	#3								
	#4	19.70	47.30	40.40	152.90	22.30	26.60	48.20	33.70
PMP	#5	25.70	33.70	40.80	58.30	21.80	28.50	53.00	28.10
075	#6	37.30	29.10	36.80	116.00	66.30	11.00	51.20	34.10
GTP	#7	42.80	26.20	28.80	161.60	56.50	19.70	50.00	14.60
	#8								
ESC	#9	20.10	8.50	30.90			22.80		
	#10	20.10	15.60	96.00			10.90		
	#11	648.80	45.90	816.40	35.00	20.60	95.90	17.30	32.40
	#12	1,986.30	43.70	410.60	8.40	6.30	56.50	9.70	20.60
Old Fort Bayou - East	#13	727.00	41.40	517.20	19.50	13.20	88.20	12.10	18.30
	#14	866.40	48.80	70.30	19.50	11.80	11.00	11.00	28.50
	#15	143.00	32.70	488.40	11.60	19.30	224.70	31.80	91.20
	#41								
	#16	2,419.60	517.20	2,419.60	125.90	63.30	1,553.10	143.90	378.40
WJCUD	#42								
	#48								
	#17	133.40	325.50	2,419.60	579.40	2,419.60	151.50	81.60	166.40
	#18	1,413.60	50.40	727.00	141.40	8.40	435.20	24.30	65.20
	#43								
	#19	218.70	166.40	2,419.60	1,553.10	2,419.60	2,419.60	387.30	2,419.60
ľ	#44								
Occar Suriano	#20	77.60	235.90	980.40	248.10	6.30		9.70	99.70
Ocean Springs	#21	70.30	82.30	2,419.60	75.40	2,419.60	1,553.10	34.10	410.60
ľ	#45								
ľ	#22	120.10	151.50	2,419.60	123.60	2,419.60	96.00	38.40	547.50
ľ	#23	72.30	160.70	2,419.60	76.30	270.00	88.60	35.50	344.80
Ocean Beach Estates	#24	29.80	82.00	2,419.60	172.50	488.40	866.40	42.00	344.80
Coutier	#25	40.80	32.40	36.40	48.10		21.60		
Gautier	#26	72.00	104.30	2,419.60	2,419.60	54.40	2,419.60	15.80	82.00
	#46								
	#27	488.40	2,419.60	2,419.60	1,986.30	2,419.60	2,419.60	2,419.60	1,986.30
Pascagoula	#47								
	#28	547.50	1,732.90	2,419.60	755.60	2,419.60	2,419.60	1,413.60	1,732.90
	#29	30.90	60.20	613.10	179.30	2,419.60	2,419.60	2,419.60	353.80
Vancleave	#30	4.10	43.70	2,419.60	96.00	126.70	186.00	275.50	22.40
Valicieave	#31	10.80		101.40	177.20	146.70	22.80		20.10
	#32	32.30	35.00	43.50	25.30		126.70		
Moss Point	#33	64.00	14.40	65.00	79.80		128.10		
	#34	62.00	235.90	613.10	102.90	285.10	920.80	133.30	65.70
Cumbest Bluff	#35 #36	105.00		45.20	<mark>2,419.60</mark>	95.90	78.00	30.10	275.50
Holona	#30	15.60	27.20	59.80			1,203.30		
Helena	#37	15.00	21.20	55.00			1,203.30		

*Coastal Recreational Waters - Water contact is discouraged on MS public access bathing beaches along the shoreline of Jackson County when EC exceed 104 colonies per 100 mL. Results above that limitation are highlighted in yellow.

Plant/City		Nov-21	Dec-21	Jan-22	Feb-22	Mar-22	Apr-22	May-22	Jun-22
	#38								
	#39								
	#40								
WJC .	#1	107.60	1,986.30	46.40	62.70	261.30	73.80	137.60	121.10
	#2	387.30	866.40	31.80	139.60	365.40	57.30	148.30	121.00
	#3								
	#4	25.60	29.80	68.90	24.30	52.90	16.80	39.30	135.40
РМР	#5	52.90	33.20	160.70	27.20	50.40	8.60	45.40	263.10
075	#6	9.70	22.30	62.70	27.50	14.80	4.40	2.00	29.80
GTP	#7	15.60	12.20	98.40	25.60	20.30	12.20	7.50	7.40
	#8								
ESC	#9	13.40			5.20			5.20	
	#10	18.70			7.40			103.90	22.30
	#11	43.00	42.20	51.20	29.80	517.20	40.20	12.20	248.10
	#12	23.30	51.20	32.70	58.40	261.30	45.00	43.70	30.90
Old Fort Bayou - East	#13	25.30	43.50	49.50	51.70	307.60	77.60	9.70	13.20
	#14	90.80	27.20	43.70	32.40	26.20	47.90	4.10	10.80
	#15	55.40	34.50	26.90	63.60	410.60	68.30	16.90	25.60
	#41								
	#16	344.80	218.70	2,419.60	69.30	1,119.90	547.50	44.30	613.10
WJCUD	#42								
ľ	#48								
	#17	1,299.70	1,299.70	224.70	248.10	2,419.60	34.10	387.30	37.90
	#18	53.50	32.40	10.80	51.20	488.40	25.90	10.90	60.50
	#43								
ľ	#19	2,419.60	613.10	235.90	35.50	1,553.10	2,419.60	2,419.60	344.80
	#44								
Occar Caringo	#20	214.30	58.50	48.10	51.20	121.10	56.90	24.60	2,419.60
Ocean Springs	#21	2,419.60	686.70	64.50	135.40	613.10	37.30	48.30	54.60
	#45								
	#22	240.00	770.10	38.80	151.50	224.20	37.30	36.40	29.20
	#23	238.20	248.10	50.40	37.90	461.10	27.20	30.30	69.70
Ocean Beach Estates	#24	1,119.90	90.90	72.80	44.60	224.70	14.60	920.80	365.40
Gautier	#25	38.30			76.30			5.20	
Gautier	#26	2,419.60	290.40	1,553.10	<u>648.80</u>	248.10	2,419.60	2,419.60	2,419.60
	#46								
	#27	2,419.60	410.60	214.30	260.30	770.10	1,011.20	2,419.60	1,986.30
Pascagoula	#47								
	#28	2,419.60	461.10	416.00	461.10	387.30	960.60	2,419.60	2,419.60
	#29	261.30	56.10	47.90	17.10	119.10	9.60	727.00	290.50
Vancleave	#30	25.00	10.10	45.00	4.10	235.90	20.90	40.80	24.60
valicieave	#31	4.10	44.10	121.00	9.80	1.00	59.40	20.90	24.30
	#32	517.20			67.00			52.00	
Moss Point	#33	86.50			80.50			14.60	
	#34	517.20	116.90	816.40	517.20	88.00	72.30	78.00	307.60
Cumbest Bluff	#35	4.10	146.70	73.80	5.20	5.20	22.60	16.90	344.10
	#36								
Helena	#37	5.20			4.10			29.80	

*Coastal Recreational Waters - Water contact is discouraged on MS public access bathing beaches along the shoreline of Jackson County when EC exceed 104 colonies per 100 mL. Results above that limitation are highlighted in yellow.

Plant/City		Jul-22	Aug-22	Sep-22	Oct-22	Nov-22	Dec-22	Jan-23	Feb-23
	#38						2,419.60	27.50	2,419.60
	#39							2,419.60	2,419.60
	#40							16.40	29.40
wjc –	#1	2,419.60	435.20	1,553.10	95.80	648.80	2,419.60	686.70	2,419.60
-	#2	307.60	517.20	307.60	37.30	980.40			2,419.60
	#3								_,
	#4	52.10	68.90	39.70	59.80	59.10	86.20	34.10	52.00
PMP	#5	135.40	104.60	21.10	727.00	145.50	86.00	48.80	28.50
	#6	46.40	39.90	23.10	78.00	57.30	29.20	44.60	29.80
GTP	#7	43.50	36.80	20.90	64.50	68.30	62.40	40.50	26.20
	#8								
ESC	#9		19.70			20.10			13.00
-	#10		26.20			23.00			8.50
	#11	78.90	43.10	32.30	816.40	235.90	68.30	34.50	30.90
	#12	727.00	13.20	14.60	866.40	137.40			28.50
Old Fort Bayou - East	#13		17.10	25.00	579.40	107.60			13.40
-	#14		19.70	24.10	547.50	93.40	37.30		79.40
	#15	235.90	21.30	686.70	547.50	123.20	45.90	19.70	20.30
-	#41						2,419.60	1299.7	2,419.60
-	#16	1,553.10	84.20	488.40	2,419.60	613.10	648.80	920.80	2,419.60
WJCUD	#42	,					2,419.60	648.8	2,419.60
	#48				2,419.60	2,419.60	2,419.60	1203.3	2,419.60
-	#17	1,046.20	113.70	1,046.20	2,419.60	816.40	2,419.60	727.00	2,419.60
-	#18	58.10	24.30	261.30	1,553.10	307.60	41.10	52.10	24.90
	#43						2,419.60	2,419.60	2,419.60
-	#19	2,419.60	613.10	2,419.60	2,419.60	980.40	2,419.60	248.90	193.50
-	#44	,					648.80	185.00	613.10
-	#20		23.10	547.50		248.90	80.50	27.50	25.30
Ocean Springs	#21	387.30	83.30	1,119.90	2,419.60	158.50	178.20	64.50	28.50
-	#45						2,419.60	574.8	547.5
-	#22	193.50	248.90	517.20	2,419.60	1,119.90	178.50	259.50	488.40
-	#23	91.20	52.90	1,413.60	2,419.60	579.40	387.30	159.70	365.40
Ocean Beach Estates	#24	1,119.90	613.10	2,419.60	1,119.90	48.90	113.70	45.00	133.60
	#25		198.90			51.20			44.80
Gautier	#26	227.70	2,419.60	2,419.60	2,419.60	2,419.60	2,419.60	142.10	88.40
	#46						214.30	344.8	579.4
-	#27	2,419.60	2,419.60	2,419.60	1,986.30	866.40	1,413.60	31.30	547.50
Pascagoula	#47						461.10	104.3	162.4
	#28	2,419.60	2,419.60	2,419.60	1,553.10	227.90	517.20	61.60	140.80
	#29	161.60	193.50	727.00	178.50	7.20	43.70	126.70	21.10
	#30	101.20	36.80	21.80	12.10	14.80			10.90
Vancleave	#31	50.40	172.50	21.10	3.10	5.20			108.10
	#32		980.40			59.80			45.00
Moss Point	#33		435.20			45.70			167.40
—	#34	178.50	2,419.60	816.40	435.20	38.80	488.40	83.90	56.30
	110-1								
		53.80	275.50	12.20	4.10	17.10	15.30		93.40
Cumbest Bluff	#35 #36	53.80	275.50	12.20	4.10	17.10	15.30		93.40

*Coastal Recreational Waters - Water contact is discouraged on MS public access bathing beaches along the shoreline of Jackson County when EC exceed 104 colonies per 100 mL. Results above that limitation are highlighted in yellow.

Plant/City		Mar-23	Apr-23	May-23	.lun-23
Tiantronty	#38	68.70		-	
	#39	71.70			,
	#40	-	18.90	,	Jun-23 2,419.60 43.90 1,553.10 45.90 48.10 34.50 23.10 23.10 34.50 23.10 34.50 23.10 34.50 2,310 34.50 2,310 34.50 2,310 34.50 2,310 34.50 2,310 34.50 2,419.60 2,419.60 2,419.60 2,419.60 2,419.60 2,419.60 38.40 2,419.60 1,732.90 980.40 2,419.60 2,419.60 38.40 2,419.60 1,732.90 980.40 2,419.60 1,732.90 980.40 2,419.60 1,732.90
WJC	#40 #1	5.10 104.30	172.80		
	#1 #2	104.30	172.00		1,555.10
	#2 #3			117.00	
	#3 #4	2,419.60	39.70	26.90	45.00
PMP	#4 #5	2,419.60	38.80		
	#3 #6	22.60	26.90		
GTP	#0 #7	35.50	33.60		
	#7	00.00	33.00	0.00	23.10
500	#0 #9			9 50	
ESC					
	#10 #11	26.20	02.40		02.40
	#11	20.20	23.10		93.40
Old Fort Bayou - East	#12				
	#13 #14				
	#14 #15	20.90	22.60		120 00
WJCUD	#41	2,419.60 178.20	488.40	-	-
	#16		1,413.60		
	#42	344.80 461.10	43.10	104.60	
	#48		(=0.00	0.40.00	
	#17	160.70			,
	#18	28.80			98.40
	#43	2,419.60	-		
	#19	102.90			
	#44	1,732.90	Image: Constraint of the state of		
Ocean Springs	#20	62.00		920.80 2,419.60 1,986.30 2,419.60 290.90 43.90 80.10 1,553.10 117.80 1 36.80 45.90 14.60 48.10 17.30 34.50 8.60 23.10 8.60 23.10 17.30 34.50 8.60 23.10 10.90 1 10.90 1 10.90 1 17.50 139.60 17.50 139.60 17.50 139.60 17.50 139.60 1986.30 2,419.60 10.460 2,419.60 104.60 2,419.60 35.00 98.40 22,419.60 1,732.90 2419.60 1,732.90 25.30 1,732.90 25.30 1,732.90 2419.60 2,419.60 33.60 1,732.90 24.19.60 2,419.60 2,419.60 2,	4 = 00.00
	#21	101.00	35.00		
	#45	365.40	816.40		
	#22	93.40	42.50		
	#23	261.30	143.90		-
Ocean Beach Estates	#24	52.00	44.60		1,732.90
Gautier	#25	0.440.00			
	#26	2,419.60	1,413.60	,	,
	#46	365.40	387.30		2,419.60
	#27	1,732.90	1,732.90		0.00
Pascagoula	#47	2,419.60	2,419.60		
	#28	2,419.60	2,419.60		
	#29	416.00			56.10
Vancleave	#30				
	#31				
	#32				
Moss Point	#33				
	#34	29.50	547.50	-	
Cumbest Bluff	#35	8.40		259.50	117.80
	#36				
Helena	#37			105.90	

*Coastal Recreational Waters - Water contact is discouraged on MS public access bathing beaches along the shoreline of Jackson County when EC exceed 104 colonies per 100 mL. Results above that limitation are highlighted in yellow.

Appendix D: Old Fort Bayou 319 Project Final Report

CWA §319(h) Nonpoint Source Grant Progress Report

EPA Strategic Plan Goal 1: Core Mission

Objective 1.2: Provide for Clean and Safe Water

Date: September 19, 2022	MDEQ Agreement #: 20-00045	State: Mississippi				
Project Name: Old Fort Bayou Watershed 319 Project						
Subgrantee/Contractor: Mississippi Soil and Water Conservation Commission (MSWCC)						
Start Date: 11-25-2019	End Date: 08-3	1-2022				

Project Budget (Federal): \$188,104.00	Expenditures to Date: \$ 23,198.69
Project Match: \$125,403.00	Match to Date: \$ 16,068.78

Purpose Statement: The purpose of this MOA is to install selected Best Management Practices ("BMP") in the Old Fort Bayou Watershed.

Milestones/Outputs:	Timeframe for Completion	Completion Date
1. Assist Natural Resources Conservation Service	Month 1-3	Complete
(NRCS) and Jackson Co Soil and Water Conservation		
District (SWCD) in the development of a Watershed		
Implementation Team (WIT) with assistance from		
MDEQ.		
Status of Milestone: This milestone is complete. Individua	•	
Implementation Team. This milestone was completed by L	and trust of the Mississipp	i Coastal Plains before
the project started.		
2. Solicit stakeholder input to develop a WBP consistent	Month 24-26	Complete
with MDEQ guidance, with assistance from WIT.		
Status of Milestone: This milestone is complete. Individua		
Implementation Team. MSWCC continues to look at addit		
when the plan needs to be updated. This milestone was con	mpleted by Land trust of th	ne Mississippi Coastal
Plains before the project started.		
3. Develop and implement an education and outreach	Month 1-36	Complete
plan in order to achieve WBP goals, with assistance from		
MDEQ and the WIT		
Status of Milestone: <i>This milestone is complete. The plan</i>	was developed before the	project started in
conjunction with he Land Trust for the Mississippi Coastal	Plain. This milestone was	completed by Land trust
of the Mississippi Coastal Plains before the project started	•	
4. Determine through intensive surveys priority areas that	Month 1-6	8/31/2022
are contributing significant pollutant loads, such as		
sediment and nutrients, in the watershed.		
Status of Milestone: This milestone is complete. Sites we	re identified by MSWCC at	nd the SWCD.
5. Issue policies and procedures for implementing the	Month 1-6	10/3/2020
project to the Jackson Co SWCD office.		
Status of Milestone: This milestone is complete. MSWCC	met with the SWCD Comm	nissioners and discussed
the project and how it is implemented, what are the eligible	e practices and other conc	erns.
6. Develop plans for BMPs and assist in establishing an	Month 1-10	8/31/2022
evaluation system in conjunction with MDEQ that		

indicates the benefits of the project, in accordance with		
the previously submitted and approved WBP.		
Status of Milestone: This milestone is complete. Plans we	ere developed for the B	MPs that were installed.
7. Inform the landowners and operators within the project area about the project and shall work to secure commitments from priority-area landowners and others willing to participate in the project.	Month 1-6	10/15/2020
Status of Milestone: <i>This milestone is complete. MSWCC in the project.</i>	will continue to seek o	out landowners to participate
8. Notify MDEQ project officer, in a timely manner, of all project site locations/ inspections/public meetings so that the project officer may have an opportunity to attend.	Month 1-36	8/31/2022
Status of Milestone: This milestone is complete.		
9. Assist participants in installing BMPs, in accordance with the guidelines developed in the latest edition of the NRCS Technical Field Manual, or other approved guidelines, and Establish at least two (2) demonstration farms.	Month 1-36	8/31/2022
Status of Milestone: This milestone is incomplete. Partic	ipation was so low tha	t there wasn't enough BMPs
installed to have two (2) demonstration farms.	1	
10. Submit blank copies of standard maintenance	Month 10-36	8/31/2022
agreements to MDEQ.		
Status of Milestone: This milestone is complete. The form		
11. Assist the MDEQ project officer in conducting inspections during construction.	Month 3-36	8/31/2022
Status of Milestone: This milestone is complete.		
12. Collect relevant GPS coordinates of all installed BMPs and Incorporate into GIS format. All Geospatial data shall be collected in a manner consistent with the Federal Geographic Data Committee endorsed standards.	Month 3-36	8/31/2022
Status of Milestone: This milestone is complete. MSWCC	C collected relevant GF	PS coordinates of all installed
BMPs and incorporate into GIS format. These coordinate the Federal Geographic Data Committee endorsed standa	s are being collected in	
13. Take adequate photo documentation before, during, and after installation of the approved BMPs.	Month 1-36	8/31/2022
Status of Milestone: This milestone is complete. MSWC	_	mentation before, after, and
during (when appropriate) on BMPs that were approved t		8/21/2022
14. Submit quarterly reports accompanying the invoice	Month 1-36	8/31/2022
showing status of tasks. Status of Milestone: <i>This milestone is complete. Quarter</i>	ly reports were submit	ted in January, April, July, &
October of each year.	Month 6.26	8/21/2022
15. Make project presentations as requested by MDEQ.	Month 6-36	8/31/2022
Status of Milestone: <i>This milestone is complete. MSWCO requested by MDEQ.</i>	, was available to mak	e project presentations when
16. Perform project management functions during the project that include but are not limited to: processing payments, data collection, watershed plan	Month 1-36	8/31/2022
implementation/revision, reporting, and invoicing.		

Status of Milestone: This milestone is complete. MSWCC performed the project management functions throughout the project to ensure timely turn arounds in these processes.

17. Submit a final report to MDEQ to include measured,	Month 36	8/31/2022	
or estimated, non-point-source, pollutant-load reductions			
or water-quality improvements, measured improvements			
in fisheries and wildlife habitat, acreage affected, pre-			
and post-site conditions and GIS data.			

Status of Milestone: This milestone is complete. MSWCC submitted a final report at the completion of the project to include measured, or estimated, non-point-source, pollutant-load reductions or water-quality improvements, measured improvements in fisheries and wildlife habitat, acreage affected, pre- and post-site conditions and GIS data.

Narrative: This project was a very difficult one for MSWCC due to many issues that happened during the project. First the COVID pandemic hit and then there were issues with being able to get supplies needed to put BMPs on the ground. Another issue was the abnormally large amounts of rain that happened during the spring and summer that did not allow implementation to proceed. Now, prices have gotten outrageous and the majority of landowners in the watershed are hobby farmers and didn't have the match money to freely turn loose of the 40% match needed to install the BMPS. This issue was caused due to the uncertainty with the markets and increased pricing in food and fuels long with just about everything else needed to survive.



EXTENSION

Water Resource Management BMPs for Golf Courses in Louisiana and Mississippi



Preface

This publication is the second in a series addressing best management practices for Louisiana and Mississippi golf courses. The first publication, *Nutrient BMPs for Golf Courses in Louisiana and Mississippi* (LSU Ag Center Pub. 3619), addresses many issues that are equally important to protecting water quality on golf courses.

Authors

Jay McCurdy, Mississippi State University Beth Baker, Mississippi State University Stacia Davis Conger, Louisiana State University AgCenter Jeff Beasley, Louisiana State University Brian LeBlanc, Louisiana State University AgCenter and Sea Grant

Other Contributions and Reviews

Al Hindrichs, Louisiana Department of Environmental Quality Coen Perrot, Mississippi Department of Environmental Quality Florance Bass, Mississippi Department of Environmental Quality Chris Coreil, NRCS, Alexandria, LA Troy Mallach, NRCS, Alexandria, LA Jim Kwasinski, Mississippi University for Women Pat Sneed, Mississippi State University Golf Course Brent McBrayer, Dancing Rabbit Golf Course Stanley Reedy, Jackson Country Club Britt Pollock, Northwood Country Club Alan Sullivan, Grand Bear Golf Course

Louisiana-Mississippi Golf Course Superintendents Association BMP Committee

Stephen Miles, Preserve Golf Course Jeremy Stevens, Preserve Golf Course Mitch O'Banion, Money Hill Golf and Country Club Brandon Reese, TPC Louisiana Ron Wright, Golf Course Superintendents Association of America



Introduction

The need to protect water resources, especially surface and groundwater quality, is a serious environmental issue. Nonpoint source pollutants, or pollutants coming from sources spread out over a large area across a landscape, are the most common threat to water resources. Thoughtful design and responsible management can improve water quality on (and off) the golf course. This goal requires having a sustainable view during construction and renovation of golf courses that takes into account the big picture and benefits everyone involved, both environmentally and economically.

The local environment and associated potential issues should be considered during design and construction of a golf course. The careful evaluation of specific site characteristics that affect water management (for example, impervious surfaces, slopes, and existing and potential wildlife habitats) should be performed in a professional manner that incorporates all stakeholders, such as developers, designers, and the community. Likewise, additions or renovations to existing golf courses should preserve or enhance the established ecosystem by considering various existing natural and man-made water features and habitats.

There are three key steps to designing, building, and operating an environmentally responsible golf course with emphasis on water management:

- 1. Create a sustainable design.
- 2. Create a natural-resources management plan for construction and routine maintenance.
- 3. Consider implementing an environmental monitoring program.

Professionals and experts, including engineers, agronomists, wildlife specialists, architects, and other specialists, should be involved throughout these steps when necessary.

Sustainable Design

A golf course should be designed so that it can be managed sustainably for long-term success by maintaining the natural ecosystem while addressing the needs of the golf course. A sustainable design should enhance the natural landscape, promote the beauty inherent to the area, and protect the environment. Though some aspects of a good design may seem costlier up front, incorporating the natural features and maintaining proper water management can reduce the need for future investments in renovations, updates, and changes while maximizing time for gameplay. A sustainable golf course design includes the following components:

- 1. Performing a site assessment in relation to the local ecosystem,
- 2. Incorporating drainage features,
- 3. Accounting for various potential flooding conditions, and
- 4. Following all federal, state, and local laws and regulations.

Site Assessment

Planning and project implementation should keep a clear focus on utilizing natural resources, especially protecting water resources within the design. The first steps in conducting a water resource assessment should be watershed identification, course mapping, and conducting an environmental inventory.

Watershed Identification

Undoubtedly, there will be times when water enters the property from adjacent landscapes and exits via downstream water bodies. Knowledge of where those water bodies are, and their designated use, will help to determine water quality compliance standards. Prior to course construction or renovation, one should investigate adjacent water bodies and the associated regulatory requirements in order to protect surface and groundwater quality.

Course Mapping

Mapping the course will provide an overview of the landscape, revealing connections between natural resources, and allow for the identification of the site's physical and biological attributes. Potential elements that should be included in mapping efforts:

Overview of the landscape

- Identify surface water flow patterns into and out of the land area.
- Identify soil types and any limitations or characteristics of associated mapping units.
- Identify adjacent land-use areas that might impact management goals.
- Designate environmentally sensitive areas such as wetlands, sinkholes, flood-prone areas, and seasonal pools.
- Map vegetation and habitat types, including those that support threatened and endangered species, biodiversity, mature areas, and areas of special economic, commercial, or recreational value.

Connections between natural resources

- Identify position of the property within the watershed/ drainage area.
- Quantify existing and potential storage of surface runoff.
- Identify hydrological connections between the course and local water bodies.
- Determine if the watershed has any previous or existing water impairments by checking the state's Clean Water Act Section 303(d) list and Section 305(b) report of impaired waters for the past 10 years.

Identification of the site's physical and biological attributes

- Plan impervious surfaces so that they are minimal and connected to pervious areas to encourage infiltration.
- Locate existing utilities such as electricity, natural gas, irrigation, and sewage.
- Locate potential connections to surface water and groundwater assets and wellheads.

Environmental Inventory

Having a visual inventory of water resources, landscape features, and position in the watershed will make it much easier to plan successful improvements to protect water resources. Additionally, knowing which watershed the site is in and adjacent to, is critical to determining if there are water quality standards the course should comply with and if impairments exist. A survey of this nature will allow the design team to identify critical areas for best management practice (BMP) implementation and natural resource protection areas.



Figure 1. Eliminate or minimize directly connected impervious areas, such as buildings and adjacent parking areas. This confluence area slows gutter runoff before it is conveyed to a retention swale. Slightly visible (center of the intersecting boulder paths) is a 10-inch metal grate. Water flows toward a bioswale across the parking lot (Figure 2).

Drainage

Drainage can be defined as the removal of excess water from the land surface. The two types of drainage are internal drainage, where water infiltrates the land surface and is ultimately stored within the soil, and surficial drainage, where water becomes surface runoff and attempts to exit the landscape. Sometimes, the only difference between generating internal or surface drainage is the residence time of the water in a specific location. Soils with low infiltration rates will require higher residence times. However, any soil can generate surficial drainage considering the slope of the area and the intensity of the precipitation (for example, flash flooding). Internal drainage is preferable to surficial drainage in most cases and should be a part of the overall golf course design if possible. However, if existing drainages (ditches, creeks, small streams) naturally drain to local water bodies, then those connections should be preserved within the design in an effort to minimize ecological impacts.

Good internal drainage is a key component of golf course design and is the best way to maintain turfgrass health and playability after rainfall. Having knowledge about the characteristics of the existing soil structure and texture is imperative to the design process, as the native soils should be preserved, if possible, for environmental and economic reasons. Soils with low infiltration rates and low hydraulic conductivities may require amendments to improve drainage. Turfgrasses with shallow root systems, such as those found on golf greens, require good-quality construction to promote internal drainage but also to create a perched water table to minimize the need for irrigation (see USGA standards for green construction).

Internal drainage may be improved through vegetation selection and management. Soil structure, thus internal drainage, is heavily influenced by plant species selection and management. Root development generally mirrors above-ground growth unless significant compaction exists to restrict root growth. Compaction testing may reveal restrictive layers caused by past equipment traffic or soil smearing from tillage equipment. Outside of highmanagement zones (greens, fairways, tee boxes, etc.), waste areas can be established with introduced or native species. In these areas, reduced vegetative management and traffic can lead to better soil structure and internal drainage for the entire course watershed. These areas also benefit wildlife species, including pollinators and other beneficial insects. If internal drainage becomes restricted, it becomes surficial drainage. Surficial drainage is normally generated from precipitation as surface runoff, which occurs when the rainfall does not absorb into the soil or evaporate into the atmosphere. Surface runoff flows naturally or in man-made confluence features, enters into local water bodies, and eventually reaches the ocean. Along the way, it picks up pollutants that may impair water quality. Surface runoff is generated by all land surfaces (large and small), including golf courses. Properly managed surface runoff is retained such that it releases slowly over time through vegetative outlets to prevent erosion, filter pollutants, and promote natural ground water recharge through internal drainage.

The storage capacity for surface runoff is designed using a specific rainfall frequency of statistical significance. For example, a golf course drainage system could be designed to process a 2- or 5-year rain event. This means that there is enough storage to handle the volume of water that statistically occurs once every 2 years or once every 5 years, determined based on historical records. In some instances, golf courses and other recreational facilities are designed to handle 20-year, 50-year, or even 100-year rainfall events, which means the golf course must process more water for perhaps a longer period of time. The design should incorporate the largest storage capacity possible that also balances the financial and physical restrictions.

In addition to volume, golf courses should be designed to improve the water quality of surface runoff, as it is the conveying force behind nonpoint source pollution. Nonpoint source pollution, occurring both naturally and by humans, may include sediment, trash, debris, nutrients, fertilizers, metals, microplastics, pesticides, petroleum products, paint particles from car washing, leaves and grass clippings, and pet and wildlife wastes. The most effective method of treatment is by preventing contaminated surface runoff completely. However, the removal of pollutants can be accomplished by routing water through various areas that contain natural systems contributing to the treatment. Contact area and time between the water and the natural system are critical to the effectiveness of the treatment. It is important that water flow as unrestrictedly as possible into these natural systems and not through pipes or gutters that dump directly into storm drains, streams, wetlands, or water bodies. In this same spirit, architects and designers should eliminate or minimize contiguously connected impervious areas, such as buildings and adjacent parking areas, as well as channelized or piped waterways, by integrating natural systems. Types of drainage systems include the following examples.

Bioswales

"Bioswale" is a general term given to any vegetated swale, ditch, or depression that transports stormwater. The two basic types of bioswales include fully vegetated and open channel, differentiated only by the amount of vegetation. Subtypes of bioswales are specified by their shape (U-shaped, V-shaped, and trapezoid).

Pros: Bioswales provide good treatment of stormwater runoff without extensive maintenance compared with other drainage systems, they slow water to improve infiltration and reduce sedimentation, and they trap pollutants in the soil where they can be naturally degraded by by soil organisms and sunlight or phytoremediated by plants.

Cons: Though most bioswales are beneficial for infiltration, only fully vegetated trapezoidal bioswales provide the full benefits of bioremediation.



Figure 2. This bioswale slows the progress of water entering a stream. The white PVC cap is a "bubble-up" emitting water from upslope storm sewers, detention basins, and roof gutters.

Vegetated Filter Strips

Vegetated filter strips provide a vegetated buffer between an area with the potential for generating polluted waters (for example, a fertilized fairway) and a water body, such as a ditch, stream, or lake. They tend to be incorporated around boundaries of water bodies and provide erosion control along the banks.

Pros: Vegetative filter strips slow runoff for higher infiltration, lower peak volumes, reduce sedimentation, and remove some nutrients and pesticides before runoff enters the water body.

Cons: Vegetated filter strips are not designed to have depressions that store surface runoff, resulting in less bioremediation compared with fully vegetated trapezoidal bioswales. Grasses should be protected from mowing to maximize the potential for pollutant removal, and alternative ground covers should be explored if this will be an issue.

Depressed Landscape Islands

Sometimes called a bioretention area, a depressed landscape island is a low area that collects water from impervious surfaces for temporary storage and infiltration. These systems may include elevated stormwater drain outlets that allow the island to hold water while settling out sediments and draining overflow more slowly. These areas should be planted with native plant species such as grasses, flowering perennials, woody shrubs, trees, or a combination of these elements to enhance plant water uptake and infiltration. Architects and designers may use depressed landscape islands in parking lots to catch, filter, and infiltrate water, instead of elevated curbs that direct untreated water into storm drains.

Pros: These cost-effective systems help to filter pollutants in runoff while providing food and shelter for wildlife, including butterflies, bees, and birds.

Cons: Poor engineering design or lack of regular landscape maintenance can cause clogging, reduced storage capacity, or low infiltration into the soil.

Neat Fact: Rain gardens fit into this category, but they may not always have drainage systems or engineered soils.



Figure 3. Use depressed landscape islands in parking lots to catch, filter, and allow water to infiltrate, instead of elevated curbs that direct water into storm drains.

Permeable Paving

Permeable paving consists of the use of pavement that allows for the infiltration of water, either directly through the porous material or through the spaces between the nonporous materials. Runoff from gutters and roof drains should flow across permeable areas that allow water to infiltrate near the point of generation rather than piping them onto impervious surfaces or into storm drains. When possible, architects and designers should maximize their use of pervious pavements, such as brick or concrete pavers separated by course aggregate or planted with ground cover/turfgrass. Examples of permeable pavements include pervious concrete, porous asphalt, paving stones, or plastic-based pavers.

Pros: Permeable paving can handle heavy loads, such as cart paths or parking lots, in addition to managing surface runoff and controlling pollutants. It also allows the incorporation of trees into the landscape by expanding the available root space with access to water for healthy and mature growth.

Cons: Permeable paving is meant to handle infiltration of precipitation occurring on its surface and not from other areas of the golf course. Though it can handle heavy loads, permeable pavement may not be appropriate for hightraffic areas and requires frequent maintenance to remain permeable over the long term.

Treatment Wetlands

Wetlands are water-treatment systems that use vegetation, soils, and microbiology to improve water quality. Natural water conveyance features are not channelized. During heavy precipitation, they are allowed to escape their banks and widen. When streams widen, their velocity slows, and sediment can fall out of solution. These flood plains allow groundwater recharge and provide natural detention basins where nutrients and sediment are retained.

Pros: Wetlands act as filters for pollutant removal and provide important habitat for wildlife and aquatic organisms. The biological activity of a healthy wetland recycles nutrients and organic matter before it can cause impairment of downstream waterways. When incorporated into a golf-course design, wetlands should be maintained as preserves and separated from managed turf areas with native vegetation or structural buffers.

Cons: Constructed or disturbed wetlands may need to be permitted to be an integral part of the stormwater management system. Most states consider wetlands as "waters of the state," a designation that carries significant legal ramifications. Furthermore, permitting requirements for wetlands can have multiple overlapping jurisdictions of federal, state, and local agencies. At the federal level alone, the U.S. Army Corps of Engineers, Environmental Protection Agency, U.S. Fish and Wildlife Service, National Oceanic and Atmospheric Administration, and maritime agencies may all be involved.

Ideally, golf course designs can take advantage of natural water systems through reestablishment in an effort to control surface runoff from stormwater. To accomplish this goal, golf-course architects and superintendents must address sediment and nutrient loads, as well as stream migration that causes unstable banks, flooding, and reductions in groundwater recharge. This may be done by restoring native flood plains and by allowing streams to return to their natural meandering state. Naturally occurring stream flows should not be changed (indicated as unbroken blue or purple streams on U.S. Geological Survey topographic maps). Also, keep in mind, natural waters or wetlands cannot be considered treatment systems and must be protected. The following is a summary of best management practices for drainage:

- Incorporate multiple drainage systems in series throughout the golf course design to maximize the benefits of each system, such as restraining the flow, promoting infiltration, trapping pollutants, and creating biodiversity.
- Eliminate or minimize impervious areas in series as much as possible by disconnecting direct connections (for example, gutters to parking lots) so that stormwater flows onto permeable areas that allow the water to infiltrate near the point of generation.
- Ensure that there are no direct connections from sources, such as gutters, subsoil drainage, French drains, and wash pads, to water bodies without first filtering through at least one of the drainage systems.
- Reduce nonpoint source pollution from entering stormwater by preventing its occurrence or by capturing and disposing of it properly. Specifically for golf courses, this includes proper waste disposal with protection from wind dispersion or overflow (for example, trash and recycling receptacles with lids) and installing sediment catch basins at wash stations. Sediment should be disposed of as waste.
- Allow and encourage natural areas with native vegetation that naturally reduce surface runoff and protect water quality while also creating buffers for benefiting wildlife habitat, reducing urban noise, and minimizing visual distractions.
- Conserve natural wetlands and avoid the incorporation of chronically flooded wetlands—as they are not suitable for turf growth and playability—in golf course design.

Flooding

Flooding typically occurs when rainfall volume exceeds the storage capacity for surface runoff. It can occur naturally from heavy rainfall, accelerated snowmelt, high winds over water, unusually high tides, and failure of water control structures within the watershed. It can be exacerbated by human activity such as land grading, building impervious structures, and removing natural vegetated areas that can absorb rainfall. Flood management strategies, including capture systems, should be included as part of the overall treatment of surface runoff in combination with best management practices for drainage. Most golf courses plan their water features to contribute to the control, storage, and treatment of surface runoff. In most cases, natural water systems such as creeks, rivers, and streams cannot be impounded without regulatory approval. There are several types of flood-management systems.

Detention Basin

A detention basin is a normally dry vegetated depression designed to hold surface runoff from an extreme precipitation event such as the 100-year storm and discharge slowly from an outlet located at the lowest point of the basin. They are also called dry ponds or holding ponds. Bunkers are not considered detention basins due to their repair costs and potential for sand erosion.

Pros: These basins are excellent in minimizing stormwater impacts due to their large storage capacity. They typically require less maintenance than other systems.

Cons: Detention basins have very little effectiveness in addressing water-quality concerns.

Neat Fact: Typically, storm drains from impervious surfaces are routed directly to a detention basin. Since the 100-year storm can produce a significant volume, outlets into the basin tend to be structural with entrance spillways and debris drop vaults that collect landscape debris.

Retention Basin

Sometimes called a wet pond or wet detention pond, a retention basin is a permanent pool of water designed to receive large amounts of surface runoff that discharges slowly through outlet structures when required.


Pros: These biologically active systems are designed to improve water quality, provide flood protection, encourage groundwater recharge, and be aesthetically pleasing.

Cons: Improperly designed basins can increase downstream flooding and peak flows instead of managing them. Lack of biodiversity along the edge of the basin can attract nuisance wildlife and reduce the water-quality benefits.

Neat Fact: The critical transitional area around the basin is called the littoral shelf. The shelf should gradually slope unevenly into the basin and contain multiple plant species to promote biodiversity. The shelf should account for approximately 30 percent of the land area of the basin.



Figure 4. This detention basin holds water temporarily and allows sediment and excess nutrients a chance to settle out or be remediated/removed before water flows into a bioswale below it (Figure 2). The white caps are "bubbleups" from storm sewers draining the roadway. The exit point is not visible but is a grated floor drain into a schedule 3034 (green PVC) 8-inch pipe.



Infiltration Basin

An infiltration basin is a normally dry vegetated depression used to encourage groundwater recharge by collecting surface runoff for infiltration through highly permeable soils. Water may also leave the basin by evaporation or by an overflow if water levels exceed capacity. These basins can also be called recharge basins or percolation ponds.

Pros: Infiltration basins have large surface runoff storage that directly contributes to groundwater recharge. They are very effective at pollutant removal since the water does not exit the system directly.

Cons: These basins should not be used in areas where there is a high groundwater table, compacted soils, high clay content, or likelihood of significant sediment in the surface runoff.

Weirs, Dams, and Other Barriers

These barriers are obstructions used to hold back water, raise the upstream water level, and control the flow rate. They're typically used in channels that convey water to the appropriate storage system or as control structures on the inlets and outlets of storage systems. In some instances, these structures must be designed to meet the standards set by the U.S. Army Corps of Engineers and possibly state agencies.

Pros: Barriers can be used to slow rapid or turbulent channels into potentially navigable waterways for additional recreational opportunities. Weirs, specifically, can help to measure the flow rate to determine the volume of water moving through the system. They can also control the spread of invasive species.

Cons: Since these barriers change the hydrological characteristics of the watershed, they can also cause ecological changes by altering fish habitats, preventing fish migration and reducing spawning habitat, and increasing upstream siltation that reduces oxygen content. Siltation may also reduce storage capacity over time, thus requiring periodic dredging. Additionally, there are potential safety concerns on the downstream side of barriers where discharged water can create a hydraulic jump, trapping humans or animals underwater if they come in contact.

Captured rainwater can help supplement irrigation needs of a golf course through the process of water harvesting. Backup sources may be needed during drought conditions or when impounded waters are not of high enough quality for use on the course. The reuse of captured stormwater for irrigation is desirable when water quality is poor to conserve potable sources, maintain hydrologic balance, and provide better water treatment.



Figure 6. This parking lot has a grid with soil infill. Over time, this surface will become compacted and may decrease in permeability.



Figure 7. This three-tiered weir system within a two-stage ditch is implemented in a drainage channel within a golf course in south Mississippi.

The best management practices for flood prevention include the following steps:

- Incorporate flood-control structures, such as capture systems and restrictive barriers, into the overall stormwater-management plan as a way to reduce flooding by providing storage while also reducing flow rates and providing water treatment.
- Ensure the proper design of storage basins to prevent flooding, detain stormwater for as long as practical for treatment and harvesting, and reduce the likelihood of algal growth, excess sedimentation, and low oxygen levels that cannot support healthy aquatic life.
- Incorporate a variety of native vegetation along the edges of basins, especially at inlets and outlets, for best effectiveness of water treatment and creating biodiversity.
- Refrain from lining/sealing a pond to store water because it alters the natural hydrological cycle and restricts the important function of groundwater recharge, which is extremely important in water-stressed areas.

Laws and Regulations

The current federal regulations for water-quality standards, including discharge into water bodies, are specified by the Clean Water Act of 1972 (CWA). Through the CWA, permits are required for discharging into navigable waters, and compliance monitoring may be required. Golf courses are responsible for complying with the regulations and are subject to requirements of federal permitting. The EPA and U.S. Army Corps of Engineers are responsible for investigating and enforcing the regulations at the federal level, but they may collaborate with state or local officials.

Federal Level

Navigable waters of the United States (WOTUS) are defined as all waters that are subject to the ebb and flow of the tide and/or used to transport interstate or foreign commerce presently, in the past, or susceptible for future use. The interpretation of this definition is subject to change, so the recommendation to consult an expert at the time of course development or modification is advised.

Dredging, filling, discharging into, or otherwise altering WOTUS without authorization may be subject to civil and criminal penalties. Consult an expert if you are unsure if WOTUS exists on or adjacent to the golf course. The following summaries of legislation provide more information about specific permitting procedures.

Section 401 of the CWA requires that any person applying for a federal permit or license, which may result in a discharge of pollutants into WOTUS, must obtain a state water-guality certification that the activity complies with all applicable water guality standards, limitations, and restrictions. No license or permit may be issued by a federal agency until certification required by section 401 has been granted. Further, no license or permit may be issued if certification has been denied. Including this 401 certification step allows states and tribes to take a more active role in decisions impacting aquatic resources for better consideration of local concerns in the federal permitting process. In most cases, Section 401 certification review is conducted at the same time as the federal agency review for a Section 404 permit. More information about Section 401 permitting can be found at https://www.epa.gov/ cwa-404/clean-water-act-section-401-certification.



Figure 8. This low-grade weir or check dam on a golf course in south Mississippi improves water quality by increasing hydraulic residence time of flowing water, allowing additional time for sediment to settle out of the water column and pollutant removal by natural processes.

Section 402 of the CWA requires National Pollutant Discharge Elimination System (NPDES) permits for all discharge from point sources into WOTUS. The purpose of this permit is to maintain water quality and human health by upholding discharge, monitoring, and reporting standards. This permit can be considered a tailored plan specific to the golf course for meeting the CWA requirements. Though the NPDES permit is federally mandated, the states hold complete, partial, or no regulatory authority. Complete authority has been given to Louisiana and Mississippi. More information about NPDES permits can be at https://www. epa.gov/npdes/npdes-permit-basics.

Section 404 of the CWA establishes a program that regulates the discharge of dredged or fill material into WOTUS, especially wetlands. The goal of this permit process is to eliminate losses of wetlands by requiring mitigation and restoration. Activities in WOTUS regulated under Section 404 include fill for development, water resource projects, infrastructure development, and mining projects. Following is the federal definition of wetlands:

Those areas that are inundated or saturated by surface or groundwater at a frequency and duration sufficient to support and, that under normal circumstances, do support a prevalence of vegetation typically adapted for life in saturated soil conditions. Wetlands generally include swamps, marshes, bogs and other similar areas.



Figure 9. This bioswale was implemented to improve water quality on a golf course in south Mississippi.

In order to determine whether an area meets this definition, a professional would look for these criteria:

- Hydrophytic vegetation vegetation that grows, competes, reproduces and/or persists in anaerobic (no oxygen) conditions (in other words, under water).
- Hydric soils soils that are saturated long enough during the growing season for anaerobic conditions to develop in the upper part.
- Wetland hydrology inundated by water sufficient to support hydrophytic vegetation and develop hydric soils.

All three criteria must be present under normal circumstances for an area to be determined as a jurisdictional wetland. For examples of the above areas, see *www.epa.gov/owow/wetlands/*.

Generally, golf courses are not exempt from Section 404 permitting, though some situations can be exempt. Even if an activity is listed as exempt, a permit is still required if it results in a reduction in reach or impairment of flow or circulation of regulated waters, including wetlands. Section 404 permitting is overseen jointly by the Department of Environmental Quality, the U.S. Army Corps of Engineers, the U.S. Fish and Wildlife Service, and the National Marine Fisheries Service. More information about Section 404 permitting can be found at *www.epa.gov/ cwa-404*.



Figure 10. This is the same bioswale pictured in Figure 9 after grass plantings to provide a buffer for improving water quality.

State Level

The states have the authority to determine their own water-quality standards to protect human health and the environment by preventing pollution. Many states utilize a classification system to separate water-quality standards based on intended use. For example, the water quality of surface runoff discharged into a water body that was classified for drinking water may have higher treatment standards than if discharged into a pond classified for agricultural irrigation. Mississippi and Louisiana have designated use classifications of their water bodies to determine water-quality criteria.

Mississippi water-quality criteria are dependent on four designated use classifications: public water supply, recreation, shellfish harvesting, and fish and wildlife. If a water body does not have a designated classification in Mississippi, it defaults to fish and wildlife use. All specific water-quality criteria associated with each designated use classification for Mississippi can be found in the Mississippi Commission on Environmental Quality Regulations for Water Quality Criteria for Intrastate, Interstate, and Coastal Waters Adopted by Commission on Environmental Quality (*www.epa.gov/sites/production/files/2014-12/ documents/ms-wqs.pdf*).

Louisiana utilizes seven designated-use classifications: primary contact recreation, secondary contact recreation, fish and wildlife propagation, limited aquatic life and wildlife use, drinking water supply, oyster propagation, agriculture, and outstanding natural resource waters. All specific numerical criteria and designated uses for water bodies in Louisiana can be found in Chapter 11 of Surface Water Quality Standards, Section 1105, Environmental Regulatory Code (www.epa.gov/sites/production/files/2014-12/ documents/lawqs.pdf).

The 303(d) list is a state's list of impaired and threatened waters, such as lakes or stream/river segments, that still require development of a Total Maximum Daily Load (TMDL). States are required to submit their list for EPA approval every 2 years. For each water body and impairment on the list, the state identifies the pollutant causing the impairment, when known. In addition, the state assigns a priority for development of TMDLs based on the severity of the pollution and the sensitivity of the uses to be made of the waters, among other factors. A state's 303(d) list is often a subset of its 305(b) reports. The TMDLs establish load allocations (nonpoint sources) and waste load allocations (point source discharges) implemented to restore impaired water bodies. After a TMDL has been completed for a water body and impairment combination, then the impairment is no longer considered on the 303(d) list. However, it is still reported on the state's 305(b) report. It is important to know if a water body on a golf course property or adjacent to the property is listed on the states 303(d) list or 305(b) report.

The 305(b) report is a state's complete report of both impaired and unimpaired water bodies. A water body may be impaired but not on the 303(d) list because a TMDL has already been completed. If a TMDL is present, it should be implemented based on state requirements for permitted dischargers or based on BMPs (nonpoint sources). If a water body is impaired but a TMDL has not yet been developed, then BMPs for nonpoint source pollution or point-source pollution permits should still be implemented.

303(d) lists and 305(b) reports respective of states can be found online:

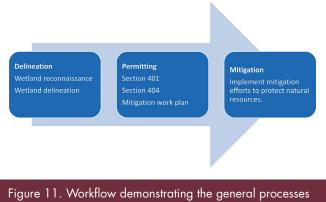
Mississippi — https://www.mdeq.ms.gov/water/ surface-water/tmdl/

Louisiana — https://www.deq.louisiana.gov/ page/2022-water-quality-inventory-integrated-report-305b303d

The Permitting Process

The first step in the process of permitting should be a wetland delineation verified by the Corps of Engineers. A wetland reconnaissance survey is a general property assessment to determine if critical areas are present on a property. If none are found, the report may be used for permitting purposes. However, a detailed wetland delineation is required for permitting if a wetland is present. It is advisable to first consult a professional to perform a wetland reconnaissance survey or a delineation. A majority of all wetland delineations are prepared by consultants and verified by the Corps. An additional resource is the National Wetlands Inventory, an integration of digital maps and historic analyses of wetlands, riparian, and deepwater habitats (*https://www.fws.gov/wetlands/data/ mapper.html*).

After the delineation process, the professional consultant can and should prepare and submit the permits on behalf of the golf course. If the permitting agency determines that there is a possibility for negatively impacting the water quality of WOTUS, mitigation may be a stipulation of obtaining and remaining in good standing of the permit requirements.



needed during permitting process of a golf course construction or renovation process.

Natural Resources Management Plan

As its own best management practice, a Natural Resources Management Plan should be developed to ensure that future decision-making fits the scope of the goals instead of making short-term decisions that create adverse and costly long-term consequences. This document should be developed simultaneously with the information collected during the development of the sustainable design and permitting process. It should also be reviewed on a regular schedule, such as a 5- or 10-year rotation, and updated after changes to the environment, both occurring naturally and through golf course renovation. This document should be easily understandable and contain the following information.

Objectives

The objectives are achievable goals for the golf course that will drive the plan for natural resources management. The goals should be developed based on the priorities determined during the permitting process as well as the priorities for operating the golf course itself. In most cases, achieving the objectives should result in a sustainable golf course operation.

Property Location and History

At minimum, this part of the plan should include a description of the land including an official survey map completed by a licensed surveyor. Additional maps focused on the property itself may be necessary depending on the resource concerns affecting the golf course. Aerial photographs should also be included, if possible. This section is also a good place to record the management history of the property to aid in future decision-making.



Figure 12. A golf course pond lacks adequate buffers around its edge. Also, the course used improper mowing practices to the pond edge.

Resource Assessment

This section of the plan describes the natural resources located on or adjacent to the property. Types of resources may include vegetation types, soils, water bodies, historical features, wildlife uses, and recreational opportunities. Following are examples of site references:

• Web Soil Survey, which includes information about soil texture, land classification, inherent internal drainage characteristics, etc.)

https://websoilsurvey.sc.egov.usda.gov/App/ HomePage.htm

- Louisiana Department of Environmental Quality https://deq.louisiana.gov/
- Louisiana Department of Wildlife and Fisheries Scenic Rivers Survey

https://www.wlf.louisiana.gov/page/scenic-rivers

- Louisiana Department of Natural Resources, which has information about water extraction and aquifers http://www.dnr.louisiana.gov/
- Mississippi Department of Marine Resources
 https://dmr.ms.gov/
- Mississippi Department of Environmental Quality https://www.mdeq.ms.gov/



Figure 13. In this drainage area on a golf course in south Mississippi, natural vegetation was allowed to grow to provide benefits for water quality.

Management Recommendations

This section details the operations that will be used to meet the long-term objectives based on the outcome of the resource assessment. The recommendations should list the general operations for the golf course and break out into specific management descriptions that will achieve the objectives. Some specific areas may require targeted management strategies in addition to the general recommendations. For example, a general recommendation could be described as maintaining stormwater systems to their full potential functionality, and the specific recommendations could include detailed maintenance requirements, instructions for maintaining biodiversity, and financial considerations for alternatives to meeting the recommendation.

There may be specific management considerations during certain situations that should also be detailed. For example, water-resource management requires appropriate mitigation techniques (such as silt fencing, temporary barriers, or traps) to prevent sediments from being washed off site and into local water bodies during construction and/ or renovation. Wherever possible, a vegetative cover should be maintained on the site until it is ready for construction, and then revegetated as soon as possible to prevent erosion.

Activity Schedule

This schedule should list necessary activities and their expected timetable for completion. Additionally, this section should be used as a continuous record of completed activities, including expenses, income, dates, places, and workers and professionals involved. An example of an activity could be the regular inspection of weirs and dams for debris and damage that may impact the function of the control device.

Supplemental Information

This part of the plan is a good place to add appendices that may help in making future decisions. Examples of appendices could include detailed financial records, lists of professionals and services with contact information, and references such as research or Extension publications.

Optional Environmental Monitoring Program

Water-quality monitoring is an option that should be considered. It can be used to determine whether outside events are changing the water quality entering the golf course or whether the golf course is having an effect (positive, negative, or neutral) on water quality exiting the golf course. It also provides a body of evidence of the golf course's environmental impact by establishing a baseline for conditions when the project started and provides an early warning of potential problems that may arise, before they become serious or expensive to address. A water-quality monitoring program will ensure the ongoing protection of water quality and provide defensible evidence that the golf course is compliant with all water-quality standards set by the state regulatory agency.

Monitoring Design and Implementation

Overall design and implementation of a water-quality monitoring program requires an understanding of watershed dynamics, hydrology, ecology, and water quality. For golf courses in the planning stage, baseline water quality levels should be measured before construction at points of entry and exit of flowing water on or surrounding the golf course and within other primary surface waters (ponds or lakes). This information can be used to form an understanding of baseline of flow and nutrient/chemical levels. For established courses, ongoing, routine water sampling provides meaningful trends over time.

After collection of baseline water-guality data, sampling should be planned for after construction is finished. Postconstruction surface-water-quality sampling should begin following the installation and maintenance of golfcourse turf and landscaping. Once construction is complete, periodic water sampling is recommended. Periodic sampling could range from monthly to three or four times a year, depending on budget, time, and labor constraints. Periodic sampling should be conducted at consistent time intervals and should consider seasonal fluctuations in landscape management (fertilizer and pesticide applications) and rainfall. Should there be no discharge on the scheduled sample date, samples should be taken during the next discharge event. Postconstruction surfacewater-quality sampling should continue through the first 3-5 vears of operation. Due to annual fluctuations in climate and rainfall in Mississippi and Louisiana, it is recommended that annual sampling during wet and dry seasons continue voluntarily, even if all water-quality standards are met in the initial 5-year period. It may also be wise to sample if a significant change has been made in course operation or design that could affect nearby water quality. Ongoing, routine water sampling provides meaningful trends over time.



Figure 14. This parking surface drains into a rain garden with unamended soils.

The purpose of quality assurance/quality control (QA/QC) is to ensure that chemical, physical, biological, microbiological, and toxicological data are appropriate and reliable, and that they are collected and analyzed using scientifically sound procedures. It is strongly recommended that a certified laboratory be used even if the data are only for proprietary use and are not reported to any regulatory agency. QA/QC procedures should be followed. Golf-course managers require sound data to make decisions, and if a golf course should ever want to produce data for an agency or to use in court to defend the facility from unwarranted charges, those data need to meet QA/QC standards to be defensible as evidence.

The best management practices for designing and implementing a water-quality monitoring program include these steps:

- Identify the appropriate sampling locations to collect the most meaningful data. Though there may be additional sampling locations in the future, the initially selected locations for sampling should remain the same over time.
- Identify an acceptable sampling rate that provides the most information economically. A seasonal sampling program (four samples per year) is recommended.
 Semiannual testing is acceptable once baseline data is established.
- Establish baseline water quality data before any construction or renovation processes to estimate change in water quality over time.
- Seek professional assistance from an environmental specialist to design an appropriate water sample collection strategy.

Sample Collection and Handling

The number of samples per course is highly variable and depends on the size, location, and number of water sources on or near the golf course. The entry and exit points of golf-course water sources are logical sampling points. However, sampling and analysis of standing water sources (ponds and lakes), springs, and any other potential irrigation sources could also be conducted.

Golf-course personnel may collect water samples for analysis, but it may be more efficient to contract with a consulting firm, university, or laboratory to collect samples and conduct the analysis. Grab water samples can be collected by simply acquiring sterile sampling jugs from an environmental monitoring company, and then collecting samples from the various sampling points; this should be done at the same time of the day. Be sure to follow the recommended collection and handling procedures of the analytical lab you are contracting with if you are collecting samples independently. It is recommended to also collect discharge or flow data, so that "loads" of water quality parameters can also be determined.

Sampling parameters are determined based on golf-course operation and basin-specific parameters of concern (these may be identified by local/state TMDL or permitting programs). Typically, samples can be analyzed for temperature, dissolved oxygen (DO), pH, conductivity, nitrogen, phosphorus, bacteria, chlorophyll a, benthic macroinvertebrates, turbidity or suspended solids, metals, and any pesticides expected to be used on the golf course.

Sampling for benthic macroinvertebrates (insects, worms, and larvae larger than 1/4 mm) can be a useful and cost-effective way to monitor water quality, as these bottomdwelling aquatic invertebrates are biological indicators that reflect current ecological conditions and cumulative impacts from environmental stress over time. However, results from sluggish bayous, ponds, and wetlands may appear to indicate poor water quality due simply to natural habitat conditions, rather than from water pollution. The EPA's Rapid Bioassessment Protocols for Use in Wadeable Streams and Rivers, as well as Mississippi's M-BISQ protocols, offer standard sampling procedures to collect and identify benthic macroinvertebrates (www.mdeg. ms.gov/wp-content/uploads/2017/05/MBISQ2015with-appendixes-FINAL-20160203c.pdf). Sampling often requires trained biologists, but local science classes. environmental volunteer groups, universities, and local and state agencies may be able to help establish a monitoring program.

The best management practices for collecting and handling samples include these steps:

- Follow the monitoring plan for recommended samplecollection methods and analytical procedures.
- Record observations of fish, wildlife, vegetation, and any other applicable environmental condition in addition to water sampling. These conditions are good indicators of overall environmental health.
- All sampling should utilize reputable equipment and qualified technicians during the collection process.

Sample Analysis and Reporting

Basic sampling of water quality on a golf course would include monitoring pH, dissolved oxygen, electrical conductivity, and water temperature. This data needs to be collected on site because these parameters can change during transport. This data is easily collected with a portable, hand-held instrument, which can measure all parameters. Companies that distribute these instruments include Hydrolab, YSI, and In-situ; models range from \$2,000 to \$5,000, depending on the number of parameters outfitted to the instrument. The newest technology also interfaces with tablets and smartphones for more efficient data collection and sharing between employees. Any use of hand-held electronic instrumentation should include proper precalibration and postcalibration to ensure the accuracy of results. Calibration requires the availability of specific standards and at least minimal wet-chemistry knowledge and equipment. If the cost for this instrument deters sampling, the cost could be split between golf courses, or you may find a local university or citizen volunteer group that monitors these parameters to cut costs. An alternative and more economical option would be to utilize an EPA method-approved surface water guality test kit to test surface waters. These kits can be purchased online from companies like LaMotte or Hach, but accurate use of the test kit will likely require training if not used by a trained professional.

In many cases, nutrient management is a primary target for the golf course. Analysis of nitrogen should include total nitrogen (TN), nitrate (NO3----N), and ammonium (NH4+---N), while analysis of phosphorus should include total inorganic phosphorus (TIP) and orthophosphate (PO43---P). Testing kits to analyze these nutrients are commercially available, but some are more accurate and reliable than others. If a golf course wants to analyze samples for nutrients on its own, explore EPAapproved methods and investigate the equipment required for the analysis. If samples are being sent to a laboratory, confirm the required collection and handling procedures beforehand. Laboratories should provide data on all forms of nitrogen and phosphorus, as long as you specifically request them, and most data will be reported in mg/L. In some states, these data reports can be compared to waterquality standards for reference. Many states, including Louisiana, do not yet have numeric nutrient criteria. And EPA recommendations may not be suitable for all locations in Louisiana and Mississippi. Analysis of samples via accredited labs also allows for analysis of pesticides.

Analysis of chemical compounds like pesticides are often more expensive than nutrient analysis, and unless an environmental concern arises, or the golf course wants to validate precision of pest control, routine analysis of pesticides is not necessary.

Sound interpretation of data is a critical part of the monitoring process. Data from all sites should be compared to state water-quality standards, when available, to determine if water-quality parameters fall within acceptable ranges. **Table 1** shows some, but not all, of the parameters that may be relevant to a golf-course waterquality monitoring program and their respective criteria for water bodies designated for aquatic life or recreation in Mississippi and Louisiana. Water quality data can be used to interpret a number of scenarios:

- · Current status compared to regulatory standards.
- Impact of the construction process by comparing before and after construction occurred.
- Effects of different management practices by comparing two different sites.
- Change over time by comparing data from the same site (seasonally, annually, or longer).

Sound interpretation of data takes good judgement and some common sense. Keep in mind, you are looking at a snapshot of the environment, which is very dynamic, and naturally fluctuates throughout the day, with changes in weather, season, and streamflow conditions. The status of streamflow (the amount of water moving through a water body over a specific time) impacts water guality and organisms like benthic macroinvertebrates. For example, high streamflows typically carry more suspended particles. and thus the water will appear cloudier and have higher turbidity. Make sure to be mindful when collecting samples to note any major "events," such as extreme weather or fertilizer application before sampling, that might contribute to results that are being interpreted. Most often, waterquality problems can be resolved by simple changes in management strategies.

The best management practices for analyzing and reporting water quality information include these steps:

- Compare monitoring results to state water-quality standards and expected functionality of the implemented water quality BMPs.
- Demonstrate responsible land- and water-use practices by implementing corrective procedures if necessary. The state authority should be notified if monitoring indicates exceedance of TMDLs or permitting requirements (point sources only).

Parameter	MS Water-Quality Standard	LA Water-Quality Standard	Importance
Dissolved Oxygen (DO)	Most waters: min. 5 mg/L Instantaneous: min. 4 mg/L.	Louisiana has water-body- spe- cific criteria that may be much lower than 5 or 4 mg/L. For specific water body standards, please reference: https://deq. louisiana.gov/resources/cate- gory/regulations-lac-title-33	Essential for aquatic organisms.
рН	Most waters: 6–9. Discharge of waters: pH shall not vary more than one unit within range. pH may exceed this range due to natural causes.	Most waters: 6–9. Discharge of waters: pH shall not vary more than one unit within range. pH may exceed this range due to natural causes.	Affects chemical and biologi- cal processes; organisms can survive only within a specified range.
Temperature	Streams, lakes, and reser- voirs: max. 32.2°C (Tennessee River max. 30°C). Coastal or estuarine waters: max. 32.2°C. Temperature measured: 5 ft in waters 10 ft or greater, mid- depth for waters less than 10 ft. Discharge shall not raise temperatures 2.8°C in streams, lakes, and reservoirs; 2.2°C in coastal or estuarine waters.	Fresh water: max. 32.2°C Estu- arine and coastal waters: max. 35°C. Max. 2.8°C rise above ambient for streams and rivers; 1.7°C in lakes and reservoirs; max. 2.2°C in estuarine and coastal waters.	Affects chemical and biological processes.
Bacteria	Culturable E. coli shall not exceed a geometric mean of 126 per 100 mL over a 30-day period. Samples during 30 days should not exceed 410 per 100 mL more than 10 percent of the time. Min. of five samples taken over a 30-day period, with no less than 12 hours between each sample.	The criteria for protection of aquatic life are based on acute and chronic concentrations in fresh and marine waters as specified in the EPA criteria doc- uments. Secondary Contact Rec- reation requires no more than 25 percent of the fecal coliform samples collected on a monthly basis shall exceed fecal coliform density of 2,000/100 mL.	Indicator of fecal contamination can cause illness.
Nitrogen	The following concentrations (dissolved) shall not be exceed- ed at any time: nitrogen (as nitrate) 10 mg/L. More specific total maximum daily loads are developed on a site-specific basis.	The naturally occurring range of nitrogen shall be maintained. This range shall not apply to designated intermittent streams. To establish the appropriate ranges/limits for nutrients, site-specific studies are used.	Essential for plant growth; necessary for metabolism and growth of aquatic organisms

¹Parameters are subject to change. Consult individual state environmental-quality agencies for most recent information.

Parameter	MS Water-Quality Standard	LA Water-Quality Standard	Importance
Phosphorus	Total maximum daily loads for phosphorus are developed on a site-specific basis.	The naturally occurring range of phosphorus shall be maintained. This range shall not apply to designated intermittent streams. To establish the appropriate ranges/limits for nutrients, site-specific studies are used.	Essential for plant growth; necessary for metabolism and growth of aquatic organisms.
Benthic Macroinvertebrates	No	No	Good indicators of water quality.
Chlorophyll a	No	No	Estimates the abundance of algae.
Turbidity/Transparency or Total Solids	Turbidity outside the limits of a 750-foot mixing zone shall not exceed the background turbidity at the time of discharge by more than 50 Nephelometric Turbidity Units (NTUs).	Ranging from 25–150 NTUs, depending on the specific type of water body.	A measure of water clarity, an indirect indicator of sedimen- tation and nutrient enrichment. Excessive turbidity impacts aquatic habitat and can impair photosynthesis.
Conductivity	There shall be no substances added to increase the conductiv- ity above 1,000 µmols/cm for freshwater streams.	No	Useful measure of general water quality. Significant changes may indicate a discharge or another source of pollution.
Chlorides	There shall be no substanc- es added that will cause the chloride content to exceed 230 mg/L in freshwater.	Specific numeric criteria are established for most water bodies in Louisiana. For specific water-body standards, please reference: https://deq.louisi- ana.gov/ resources/category/regula- tions-lac-title-33	Can be a useful indicator of riv- er/groundwater contamination, as chloride is ubiquitous to all water resources at small concen- trations. Many water-regulating companies utilize chloride to check contamination levels of rivers and potable waters.
Sulfates	No	Specific numeric criteria are established for most water bodies in Louisiana. For specific water-body standards, please reference: https://deq.louisi- ana.gov/resources/category/ regulations-lac-title-33	Part of naturally occurring minerals in some soil and rock formations that contain ground- water
Total Dissolved Solids	There shall be no substances added to the waters to cause the dissolved solids to exceed 750 mg/L as a monthly aver- age value, nor exceed 1,500 mg/L at any time for freshwater streams.	Specific numeric criteria are established for most water bodies in Louisiana. For specific water-body standards, please reference: https://deq.louisi- ana.gov/resources/category/ regulations-lac-title-33	The amount of solid material dissolved in water, commonly expressed in terms of mg/L.

Conclusion

Golf courses in Louisiana and Mississippi play an important role in water resource management. In addition to providing urban greenspace and wildlife habitat, their open spaces and permeable surfaces offer opportunities to manage and capture stormwater for the benefit of downstream ecosystems. Properly implemented best management practices can also be economical considering long-term implications for poor management. In all cases, it is recommended to consult the appropriate experienced professionals.

References

Audubon International. 2006. Golf and the Environment Fact Sheets. https://auduboninternational.org/golf-and-the-environment/

Barbour, M. T., J. Gerritsen, B. D. Snyder, and J. B. Stribling. 1999. Rapid Bioassessment Protocol for Use in Streams and Wadeable Rivers: Periphyton, Benthic Macroinvertebrates, and Fish, Second Edition. EPA-841-B-99-002. U.S. Environmental Protection Agency; Office of Water; Washington, D.C.

https://www3.epa.gov/region1/npdes/merrimackstation/pdfs/ar/AR-1164.pdf Demers, C., A. Long, and R. Clausen. 2016. What Is in a Natural Resource Management Plan?

http://edis.ifas.ufl.edu/fr126

Florida Department of Environmental Protection. 2012. Best Management Practices for the Enhancement of Environmental Quality on Florida Golf Courses.

https://flgolfbmp.com/

Louisiana Department of Environmental Quality, Office of Water Resources. 2015. Environmental Regulatory Code, Chapter 11: Surface Water Quality Standards.

https://www.epa.gov/sites/default/files/2014-12/documents/lawqs.pdf

Mississippi Department of Environmental Quality. 2016. Mississippi Commission on Environmental Quality Regulations for Water Quality Criteria for Intrastate, Interstate, and Coastal Waters Adopted by Commission on Environmental Quality. Part 6: Chapter 2.

https://www.mdeq.ms.gov/wp-content/uploads/2022/02/11-Miss.-Admin.-Code-Pt.-6-Ch.-2_MCEQ-Adopted-07-27-2021_EPA-Approved-12-17-2021-1.pdf

Mississippi Forestry Commission. 2008. Best Management Practices for Forestry in Mississippi.

https://www.mfc.ms.gov/forest-health/water-quality-and-forestry-best-management-practices/

- North Carolina Cooperative Extension Service. Stormwater Wetlands for Golf Courses. Publication EBAE-2xx-1-07. https://content.ces.ncsu.edu/stormwater-wetlands-for-golf-courses
- Pennsylvania Department of Environmental Protection. 2009. Golf Course Water Resources Handbook of Best Management Practices.

https://montgomeryconservation.org/wp-content/uploads/2016/12/Golf_BMP_Handbook.pdf State of Oregon Department of Environmental Quality. 2003. Biofilters for Stormwater Discharge Pollution Removal. USEPA. 2017. Constructed Wetlands.

https://www.epa.gov/wetlands/constructed-wetlands

USEPA. 2018. Soak Up the Rain: Rain Gardens.

https://www.epa.gov/soakuptherain/soak-rain-rain-gardens

Virginia Golf Course Superintendents Association. 2012. Environmental Best Management Practices for Virginia's Golf Courses.

https://cdn.cybergolf.com/images/373/Virginia-BMP-Full-Report-final.pdf

Water Quality for Golf Course Superintendents and Professional Turf Managers. 2001. North Carolina State University Extension Service, Publication AG-623.



The information given here is for educational purposes only. References to commercial products, trade names, or suppliers are made with the understanding that no endorsement is implied and that no discrimination against other products or suppliers is intended.

Publication 3369 (POD-11-22)

Distributed by Jay McCurdy, PhD, Plant and Soil Sciences.

Copyright 2023 by Mississippi State University. All rights reserved. This publication may be copied and distributed without alteration for nonprofit educational purposes provided that credit is given to the Mississippi State University Extension Service.

Produced by Agricultural Communications.

Mississippi State University is an equal opportunity institution. Discrimination in university employment, programs, or activities based on race, color, ethnicity, sex, pregnancy, religion, national origin, disability, age, sexual orientation, gender identity, genetic information, status as a U.S. veteran, or any other status protected by applicable law is prohibited.

Extension Service of Mississippi State University, cooperating with U.S. Department of Agriculture. Published in furtherance of Acts of Congress, May 8 and June 30, 1914. STEVE MARTIN, Interim Director

No.	Management Action	Watershed Management Category	Goals and Objectives	Pathogen Reduction Effectiveness*	Cost Estimate**	Implementer and Potential Partners	Potential Funders	Milestones	Proposed Implementation Schedule (S < 5 Years, L > 5 Years)
1	Reinstate Jackson County Stormwater Task Force and establish subcommittee to oversee Coordination of Old Fort Bayou Watershed Partnership	Watershed Partnership	2a, but critical to accomplishing all goals and objectives	n/a	n/a	Jackson County, Ocean Springs and Gautier with support from Allen Engineering	n/a, currently funded through MS4 Stormwater Management Plan implementation	Subcommittee formed to oversee implementation of Old Fort Bayou Watershed Implementation Plan	(S < 5 Years, L > 5 Years) S S
2	Study: Primary Source(s) of Pathogens	Data Gaps	3a, 3b	n/a	TBD at time services requested	Subcontractor with assistance from MDEQ	MDEQ with potential grant funding	Old Fort Bayou Watershed Partnership to determine if this is feasible and a priority	
3	Study: Nutrients	Data Gaps	3a, 3b	n/a	Internal to MDEQ	MDEQ	MDEQ	Old Fort Bayou Watershed Partnership to determine if this is feasible and a priority	S
4	Study: Erosion and Sediment Delivery Rates	Data Gaps	1a	n/a	TBD at time services requested	Subcontractor with assistance from MDEQ	MDEQ with potential grant funding	Old Fort Bayou Watershed Partnership to determine if this is feasible and a priority	S

No.	Management Action	Watershed Management Category	Goals and Objectives	Pathogen Reduction Effectiveness*	Cost Estimate**	Implementer and Potential Partners	Potential Funders	Milestones	Proposed Implementation Schedule (S < 5 Years, L > 5 Years)
5	Conservation and trail connections along Old Fort Bayou	Priority Projects	4c	n/a	Dependent on possibility of land donation or acquisition	LTMCP	Land donation or funding for land acquisition may be necessary to proceed. Certain grants (i.e. Tidelands Trust Fund Program and/or Natural Resource Damage Assessment and Restoration Program) will pay for land acquisition and restoration activities.	Land acquisition and restoration	S
							Grants may pay for recreational trails including Five Star grants through National Fish and Wildlife Foundation/Southern Company, Outdoor Recreation Grant through the Mississippi Department of Wildlife, Fisheries and Parks or the National Park Service. Larger-scale infrastructure can possibly be worked into RESTORE	Access points and trail development	L

No.	Management Action	Watershed Management Category	Goals and Objectives	Pathogen Reduction Effectiveness*	Cost Estimate**	Implementer and Potential Partners	Potential Funders	Milestones	Proposed Implementation Schedule (S < 5 Years, L > 5 Years)
6	Strengthen monitoring requirements and accountability tied with MS4 General Permit reports	Priority Projects	1, 2	Unknown	Internal to MDEQ	MDEQ	MDEQ	Update MS4 State Permit	5
7	Golf Course BMPs	Priority Projects	1, 3	Unknown	BMP-dependent	The Preserve Golf Club	The Preserve Golf Club with possible grant funding from EPA Section 319 or Natural Resource Damage Assessment and Restoration Program.	Complete implementation of BMPs per the GCSAA Best Management Practices Planning Guide	S
						Gulf Hills Golf Course	Gulf Hills Golf Course with possible grant funding from EPA Section 319 or	Develop short and long-term BMP goals and start implementation	S
							Natural Resource Damage Assessment and Restoration Program.	Complete implementation of BMPs per the GCSAA Best Management Practices Planning Guide	L

No.	Management Action	Watershed Management Category	Goals and Objectives	Pathogen Reduction Effectiveness*	Cost Estimate**	Implementer and Potential Partners	Potential Funders	Milestones	Proposed Implementation Schedule (S < 5 Years, L > 5 Years)
8	Urban Ordinances and Low Impact Development	Priority Projects, Urban: Nonstructural and Education and Outreach	1	n/a	n/a	Jackson County, Ocean Springs and Gautier with support from GCCDS	Assessing and updating ordinances part of MS4 Stormwater Management Plans. GCCDS has current funding through USDA NRCS to do education and outreach.	Determine recommended changes and/or additions and work toward adoption.	5
								Promote Low Impact Development and nature-based stormwater management Strategies	Ongoing
9	Critical Area Planting	Priority Projects, Agricultural and Rural: Structural	1,2c,3	50-90%	\$260-\$415/acre	Property owners with assistance from Jackson County Soil and Water Conservation District	Property owner with possible assistance from EPA Section 319 or cost-share program through USDA.	32 acres	5
10	Fencing	Priority Projects, Agricultural and Rural: Structural	1,2c,3	30-60%	\$1.55-\$5.20/foot	Property owners with assistance from Jackson County Soil and Water Conservation District	Property owner with possible assistance from EPA Section 319 or cost-share program through USDA.	12,500 ft	S
11	Grade Stabalization Structures	Priority Projects, Agricultural and Rural: Structural	1,2c,3	60%	\$5,180/unit	Property owners with assistance from Jackson County Soil and Water Conservation District	Property owner with possible assistance from EPA Section 319 or cost-share program through USDA.	5 units	S

No.	Management Action	Watershed Management Category	Goals and Objectives	Pathogen Reduction Effectiveness*	Cost Estimate**	Implementer and Potential Partners	Potential Funders	Milestones	Proposed Implementation Schedule (S < 5 Years, L > 5 Years)
12	Heavy Use Area Protection	Priority Projects, Agricultural and Rural: Structural	1,2c,3	Unknown	\$1-\$2/acre	Property owners with assistance from Jackson County Soil and Water Conservation District	Property owner with possible assistance from EPA Section 319 or cost-share program through USDA.	8,000 acres	S
13	Pipeline	Priority Projects, Agricultural and Rural: Structural	1,2c,3	Unknown	\$1.05-\$2.07/foot	Property owners with assistance from Jackson County Soil and Water Conservation District	Property owner with possible assistance from EPA Section 319 or cost-share program through USDA.	3,600 ft Implemented on private property	S
14	Stream Bank Protection	Priority Projects, Agricultural and Rural: Structural	1,2c,3	50-90%	\$1.05-\$5.20/acre	Property owners with assistance from Jackson County Soil and Water Conservation District	Property owner with possible assistance from EPA Section 319 or cost-share program through USDA.	1,600 acres	S
15	Grassed Waterways	Priority Projects, Agricultural and Rural: Structural	1,2c,3	60%	\$1,036-\$2,075/unit	Property owners with assistance from Jackson County Soil and Water Conservation District	Property owner with possible assistance from EPA Section 319 or cost-share program through USDA.	10-15 units	S
16	Pond (Alternative Water Source)	Priority Projects, Agricultural and Rural: Structural	1,2c,3	Unknown	\$3.11-\$5.20/acre	Property owners with assistance from Jackson County Soil and Water Conservation District	Property owner with possible assistance from EPA Section 319 or cost-share program through USDA.	2,000-2,200 acres	S
17	Tank/Trough	Priority Projects, Agricultural and Rural: Structural	1,2c,3	Unknown	\$4,766/unit	Property owners with assistance from Jackson County Soil and Water Conservation District	Property owner with possible assistance from EPA Section 319 or cost-share program through USDA.	10 units	S

No.	Management Action	Watershed Management Category	Goals and Objectives	Pathogen Reduction Effectiveness*	Cost Estimate**	Implementer and Potential Partners	Potential Funders	Milestones	Proposed Implementation Schedule (S < 5 Years, L > 5 Years)
18	Conservation and Riparian Buffers	Conservation and Restoration	1c, 4c	50-90%	Dependent on the property, donation or sales agreement, and extent of restoration needed.	LTMCP, TNC or other land conservation entity.	Land donation or funding for land acquisition may be necessary to proceed. Certain grants (i.e. Tidelands Trust Fund Program and/or Natural Resource Damage Assessment and Restoration Program) will pay for land acquisition and restoration activities.	15+ acres starting with Management Action 5	S
					Forest Buffer: \$207- 726/acre to plant and maintain. Grass Buffer: \$104- 415/acres to plant and maintain.	Property owners	Property owner, cost- share program through USDA or Mississippi Reforestation Tax Credit.	TBD based on assessment of acreage acquired	S-L
19	Living Shorelines and Marsh Restoration	Conservation and Restoration	2c, 3c	50-90%	n/a or TBD at time services requested	Management Action 2	If funds are needed, most likely will need to be covered by a private sponsor.	Determine priority areas through visual survey	S
				\$3.11/plant/LF to \$207/LF depending on wave energy and amount of hard stabalization needed	Private land owners with support from Coastal Research and Extension Center	Property owner with possible grant funding or cost- share.	One high priority project implemented	L	

No.	Management Action	Watershed Management Category	Goals and Objectives	Pathogen Reduction Effectiveness*	Cost Estimate**	Implementer and Potential Partners	Potential Funders	Milestones	Proposed Implementation Schedule (S < 5 Years, L > 5 Years)
20	No Wake Zones	Recreation and Ecotourism	1	n/a	Locations for No Wake Zones can be determined for a minimal cost by Jackson County and Ocean Springs with assistance from DMR. Signage is roughly \$110/sign including post and installation	Jackson County and Ocean Springs with assistance from DMR	Potential funding from DMR or EPA Section 319	Determine locations for No Wake Zones	S
								Install signage	S
21	Watershed Signage	Recreation and Ecotourism	2	n/a	Locations for signage can be determined for a minimal cost by the Old Fort Bayou Watershed Partnership with assistance from Jackson County, Gautier, Ocean Springs and MDEQ. Signage is roughly \$110/sign including post and installation	Jackson County, Gautier, Ocean Springs and MDEQ	Potential funding through EPA Section 319	Determine locations for signage	S
22	Consider undative	Decreation and	2	n/n	TPD at time convices	Cubcontractor	LLC Fich and Wildlife	Install signage	S S
22	Consider updating the MS Sandhill Crane National Wildlife Refuge's 2007 Comprehensive Conservation Plan	Recreation and Ecotourism	2	n/a	TBD at time services requested	Subcontractor with assistance from Mississippi Sandhill Crane National Refuge	U.S. Fish and Wildlife Service	Develop a Visitors Services Plan for Mississippi Sandhill Crane National Refuge	

No.	Management Action	Watershed Management Category	Goals and Objectives	Pathogen Reduction Effectiveness*	Cost Estimate**	Implementer and Potential Partners	Potential Funders	Milestones	Proposed Implementation Schedule (S < 5 Years, L > 5 Years)
23	Assessment of remaining nonfunctioning septic in Jackson County	Waste and Wastewater	3b	n/a	Internal to MSDH	MSDH	MSDH	Updated assessment shared with JCUA	S
24	Include inspection requirement in Mississippi's Onsite Wastewater Regulations	Waste and Wastewater	3b	n/a	Internal to MSDH	MSDH	MSDH	Updated regulations	S
25	Support ongoing efforts of JCUA to connect residents to public sewer system	Waste and Wastewater	3b	70-90% for septic retrofits and 100% for connection of septic to utility lines	Approximately \$7,500 per residence. *cost includes abandonment of on- lot disposal system tanks	JCUA	GOMESA, RESTORE, ARPA, etc.	125 connections per year	Ongoing
26	Septic System Maintenance Education	Waste and Wastewater and Education and Outreach	3b, 2	n/a	Administrative expenses along with costs associated with printing and mailing/distribution	Jackson County with assistance from MDEQ and Mississippi Department of Health	Jackson County with potential grant funding from EPA Section 319	Adopt and implement program similar to Coast-A-Syst	S-L
27	Coastal Cleanup Extension and other Cleanup events/incentives	Litter	2c, 3c	n/a	Minimal expenses to be absorbed by MS Coastal and Inland Cleanup Programs	MSU Coastal Research and Extension Center	Current funders of MS Coastal and Inland Cleanup Programs	Add 1-2 cleanup sites along Old Fort Bayou and/or within watershed	Ongoing
					Minimal additional expenses to existing event(s)	Dependent upon event	n/a	Add cleanup component to Battle of the Bayou and other events held on or adjacent to Old Fort Bayou	Ongoing
					Minimal additional expense to retaurant/business	TBD	n/a	Restaurants along Bayou and other business to offer incentives for litter cleanup	Ongoing

No.	Management Action	Watershed Management Category	Goals and Objectives	Pathogen Reduction Effectiveness*	Cost Estimate**	Implementer and Potential Partners	Potential Funders	Milestones	Proposed Implementation Schedule (S < 5 Years, L > 5 Years)
28	Trash Catches	Litter	3с	n/a	n/a	Jurisdictions - primarily City of Ocean Springs	Jurisdictions - primarily City of Ocean Springs.	Inventory and prioritize sites to install catches	S
		ing Litter 2c	3c n/a	\$52-\$155 /stormdrain		Potential funding through Keep America Beautiful	Install 3 trash catches in high priority locations	S	
29	Street Sweeping	Litter 3c	3c	n/a	n/a	Jackson County, Ocean Springs and Gautier	n/a	Identify high priority roadways in watershed	S
					\$110/curb mile if already own machine	Jurisdictions and MDOT	Jurisdictions, MDOT	Petition jurisdiction to increase frequency and miles swept	Ongoing
30	Adopt -a-Roadway	Litter 3c n/a	Adopt -a-Roadway Litter 3c n/a	n/a	n/a	Jurisdictions	n/a	Identify high priority roadways in watershed	S
					One-time costs: \$207/sign and est. \$36/person for resusable supplies including a trash grabber, gloves and safety vest. Annual costs include \$21/adopted roadway segment for trash bags. Jurisdictions will also need to pick up grarbage bags on the roadways after clean- up and may incure some minimal additional expenses.	Jurusdictions	Jurisdictions and/or grant through Keep America Beautiful	Implement program with a goal of having 5 roadway segments adopted	S

No.	Management Action	Watershed Management Category	Goals and Objectives	Pathogen Reduction Effectiveness*	Cost Estimate**	Implementer and Potential Partners	Potential Funders	Milestones	Proposed Implementation Schedule (S < 5 Years, L > 5 Years)
31	Coast Technical Manual	Urban: Nonstructural	2b	n/a	Funding needed dependent on creation of new manual or adoption of existing manual.	MDEQ, MASGC, DMR	MDEQ, MASGC, DMR	Review current technical documents compared to newly revised Georgia Coastal Supplement	S
								Take action to revise existing or adopt Georgia Coastal Supplement	L
32	Fertilizer Ordinance	Urban: Nonstructural	3	n/a	Minimal administrative and/or legal expenses	Jackson County, Ocean Springs and Gautier	Jackson County, Ocean Springs and Gautier	Ordinance adoption	S
33	Enforcement of Stormwater Pollution Prevention Plans	Urban: Structural	3	n/a	Administrative Expenses. Potential need for additional staff or staff hours.	Jurisdictions, MDEQ	Jurisdictions, MDEQ	Increase monitoring and enforcement of SWPPPs	Ongoing
34	Drainage Swale Maintenance	Urban: Structural	1b, 3	n/a	\$1.05/foot annually	Jurisdictions with guidance from MDEQ/EPA	Jurisdictions	Jurisdictions to stop scouring ditches as part of regular maintenance	Ongoing
35	Rain Barrels	Urban: Structural	1b, 3	n/a	\$52-\$155	Property owners	Property owners	Implemented on private property	Ongoing
36	Rain Gardens	Urban: Structural	1b, 3	Unknown	\$3.10-\$5.20/square foot	Property owners	Property owners	Implemented on private property	Ongoing
37	Logging and Forestry Ordinance	Rural: Nonstructural	1	n/a	Minimal administrative and/or legal expenses	Jackson County	Jackson County	Adopt ordinance	L

No.	Management Action	Watershed Management Category	Goals and Objectives	Pathogen Reduction Effectiveness*	Cost Estimate**	Implementer and Potential Partners	Potential Funders	Milestones	Proposed Implementation Schedule (S < 5 Years, L > 5 Years)
38	Education in Schools	Education and Outreach	2, indirectly accomplishes other water quality goals 1 and 3	n/a	Multi-day program with field experience is between \$30-60K per school depending on programming. 1- day, in-class programming is around \$500 per school.	GCCDS and LTMCP with assistance from MDEQ and Jackson County and Ocean Springs School Districts	Potential funding through EPA Section 319, NOAA, and/or NRCS	Expand education programming to St. Martin Middle School, St. Martin Elementary School, Ocean Springs Upper Elementary School and Pecan Park Elementary School	S
					Classroom shows, paid for by Section 319	Schools in partnership with Bayou Town Productions, MDOT or other watershed/anti- litter education groups	MDEQ	3 general watershed education and anti- litter education programs brought to St. Martin Upper Elementary School, Ocean Springs Upper Elementary School and Pecan Park Elementary School	S
					MSU's Coastal Research and Extension Center programs including Plastic Free Gulf Coast and S.W.A.P.S. have existing funding to work in schools.	MSU Coastal Research and Extension Center	Current funders of MS Coastal and Inland Cleanup Programs	Programs held at St Martin Middle School and Upper Elementary School, in addition to Ocean Springs Upper Elementary School	S
39	Education through Arts Organizations	Education and Outreach	2, indirectly accomplishes other water quality goals 1 and 3	n/a	Rain barrels cost between \$50-\$150 and rain gardens are \$3-\$5/square foot. Signage and artistic components potentially add additional expense	Walter Anderson Museum of Art, FACE, etc.	Arts organizations with potential funding assistance through the Mississippi Arts Commission, Bacot McCarty Foundation, etc.	1 art/environmental installation at Walter Anderson Museum of Art and FACE	S

No.	Management Action	Watershed Management Category	Goals and Objectives	Pathogen Reduction Effectiveness*	Cost Estimate**	Implementer and Potential Partners	Potential Funders	Milestones	Proposed Implementation Schedule (S < 5 Years, L > 5 Years)
40	Projects for Scout Troops	Education and Outreach	2	n/a	n/a	Boy Scout Troops	n/a	At least 2 local scouts achieving their Soil and Water Conservation Badge through projects that apply to Old Fort Bayou Watershed	
					Minimal administrative expenses	Mississippi Sandhill Crane National Wildlife Refuge, LTMCP, TNC and Boy Scout Troops	n/a	Develop fire ecology merit badge	S
41	Pet Waste Education	Education and Outreach	3b, 2	Unknown	No cost or cost of printing if included in regular mailing or newsletter or distributed at local pet- related businesses such as veterinary clinics	Jurisdictions and local pet-related businesses	Possible grant funding available through Keep America Beautiful	1 educational ad, mailer or flier distributed in each jurisdiction	S
42	Pet Waste Signage and Receptacles	Education and Outreach	3b, 2	Unknown	n/a	Jurisdictions	Jurisdictions with possible grant funding available through Keep America Beautiful	Identify high priority locations within the watershed.	S
					\$200-\$600 per receptacle/sign combination			Install at least 5 receptacles with signage	S
43	Low Impact Development	Education and Outreach	2, indirectly accomplishes other water quality goals 1 and 3	n/a	n/a	GCCDS	GCCDS has current funding through USDA NRCS to do education and outreach. Demonstration projects are implemented as outside funding allows.	Continue to do outreach and education in the watershed and coastwide promoting benefits of nature- based solutions to stormwater management.	Ongoing

*BMI Environmental Services, LLC and Nutter & Associates, Inc. Prepared for Land Trust for the Mississippi Coastal Plain. (2018). Old Fort Bayou Fecal Coliform Bacteria Total Maximum Daily Load Reduction Plan.

**All prices will vary depending upon the site preparation needed, contractor pricing, and the market for the products that will be needed to install the Best Management Practice

Appendix G: Boardwalk and Trail at The Inlet

The Overlook at Old Fort Bayou

In July 2023 the Land Trust for the Mississippi Coastal Plain, in partnership with Mississippi State University's Gulf Coast Community Design Studio, completed the construction of a trail and boardwalk system on their 18.6 acre property adjacent to The Inlet mixed-use development in Ocean Springs. Work done on the property included habitat restoration, trail develop, and construction of a boardwalk and overlook. The work was identified as a priority project in the 2018 Old Fort Bayou Watershed Implementation Plan. Funding for implementation was provided in part by the EPA under an assistance agreement FY2019 Nonpoint Source Grant (#C999486619) to MDEQ, and facilitated through the MDEQ Nonpoint Source and Basin Management Branch.

On-grade trails from both the east and west ends of the property lead to a 500' boardwalk meandering through the forested upland and stretching over the tidal marsh system. Marsh and upland habitat seen along the boardwalk provide a protective buffer that helps to keep waters in the bayou and downstream estuaries clean and healthy. Access to these areas provides valuable opportunities for the public and for students to increase understanding of the value and function of these systems. The trail and boardwalk system were named The Overlook at Old Fort Bayou as part of a community naming process in June 2023. Inspring quotes engraved in the boardwalk's guardrail were also the result of community input. LTMCP has also begun looking at the feasibility of connecting The Overlook at Old Fort Bayou to the existing trail system at Twelve Oaks Nature Preserve.




View from the kayak launch.



Marker #2. The West Entrance. An on-grade trail leads users to the 500' boardwalk and overlook.



The long span over the marsh affords a 360° view.



Visitors tour the trail during the opening celebration, August 2023.

The Yellow Jacket Interpretive Trail

Slated for completion in 2023, The Yellow Jacket Interpretive Trail meanders through more than 32 acres of forested wetland and is bisected by a tributary of Bayou Talla within the Old Fort Bayou Watershed. The mile-long trail offers endless opportunities for STEM education within a variety of ecosystems that provide natural filtration for stormwater and air purification as well as habitat for wildlife that depends upon our region's natural plant communities.

This project was identified as a priority project in the 2018 Old Fort Bayou Watershed Implementation Plan and is the result of a partnership between the Land Trust for the Mississippi Coastal Plain, Mississippi State University's Gulf Coast Community Design Studio, LaTerre Bioregional Center, and St. Martin High School.

While the outdoor classroom and trail is accessible by St. Martin High School, Middle School, and Upper Elementary, the trail and classroom had not been managed for many years. The project has restored the original trail and outdoor classroom and expanded on it to provide an additional outdoor classroom, a needed crossing, and a water quality testing platform. GCCDS provided design-build and construction oversite, as well as in-classroom teaching. LaTerre created the plan for the trail markers, the map for the entry kiosks, and developed the field guide describing the various ecotones to be experienced as users navigate the trail. Community volunteer teams included the Navy Seabees, school faculty, and various student groups. Women-in-Construction, Biloxi, MS, will be engaged in the project as a training opportunity throughout Phase 3.

Funding was provided in part by the EPA under an assistance agreement FY2019 Nonpoint Source Grant (#C999486619) to MDEQ, and facilitated through the MDEQ Nonpoint Source and Basin Management Branch.



- Phase 1 included the design and construction of two entry kiosks and refurbishing of the outdoor classroom at Station 20 (2021).
- Phase 2 included the construction and installation of trail markers to depict the 22 learning stations throughout the trail, and the construction of a 70' boardwalk at Stations 2 and 3 that allows access to the whole trail from the St. Martin High School Entrance (2021).
- Phase 3 is now underway to replace a 150' bridge at Station 10 and a water quality testing platform at Station 22 (2023) with funding from Mississippi Power.
- Phase 4 is a future phase that will work with students to develop interpretive signage along the trail, and a new outdoor classroom at the Upper Elementary and Middle School Entrance.





GCCDS works with student groups to install trail markers and build a 70' boardwalk that will ensure trail access from the St. Martin High School Entrance.



Two new entry kiosks were designed by GCCDS and LaTerre Bioregional Center. GCCDS coordinated the construction process with students, faculty, and community members.

The completed 70' boardwalk allows students to access the whole trail and expands opportunities for water quality and soil science education.